procel # 10-08-41-31 Hunters Mil Rd.

BOWMAN SURVEYING P.O. BOX 207 FRAZEYSBURG, OHIO 43822 PH./FAX (740) 828-2204

SURVEY DESCRIPTION FOR Cynthia Stotts

PART OF PARCEL 10-08-41-31-000 (0.697 Acres) 10-08-41-32-000 (0.003 Acres)

Situated in Lot 17, of George Adams Subdivision of Quarter Township 1, T-3-N, R-8-W, U.S.M.L., Cass Township, Muskingum County, Ohio. Being part of the lands of Cynthia Stotts as conveyed in Deed Book 1127 page 391 of the Muskingum County Deed Records, and being described as follows:

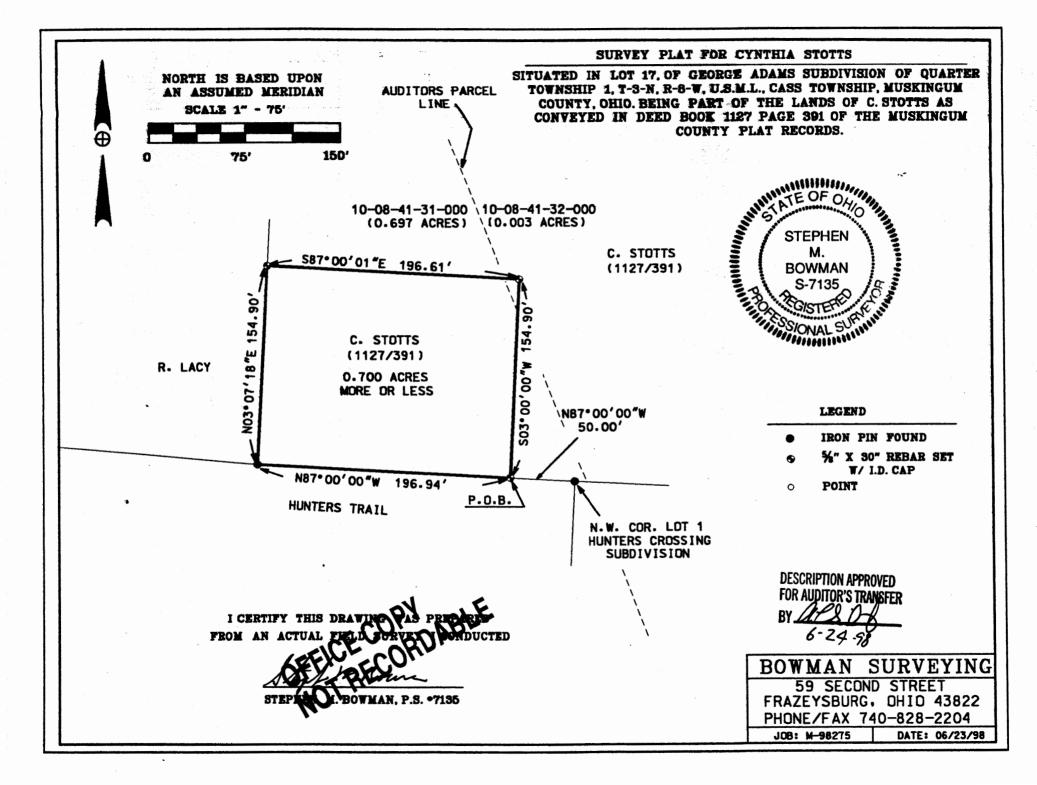
Commencing at an iron pin found in the Northwest corner of lot 1 of Hunters Crossing Subdivision; thence, N.87°00'00"W. a distance of 50:00 feet along the North line of Hunters Trail to a set rebar, BEING THE POINT OF BEGINNING;

- thence, N.87°00'00"W. a distance of 196.94 feet along the north line of said road to a found iron pin on the Southeast corner of the lands of R. Lacy;
- thence, N.03°07'18"E. a distance of 154.90 feet along said Lacy lands to a set rebar;
- thence, **S.87°00'01"E.** a distance of **196.61** feet through the lands of C. Stotts (1127/391) to a set rebar;
- thence, **S.03°00'00"W.** a distance of **154.90** feet through said Stotts lands to the point of beginning.

The above described parcel contains 0.700 acres, more or less, and is subject to all legal easements and right of ways. All set rebars are 5/8" x 30" rebars with plastic I.D. caps. North is based upon an assumed meridian.

Descortion Was provide from an actual survey by Bowman Surveying, Stephen M. Bowman FG. 47135. June 23, 1998.

**DESCRIPTION APPROVED** FOR AUDITOR'S



PAUCEL # 10-09-41-31

BOWMAN & ASSOCIATES 59 SECOND STREET FRAZEYSBURG, OHIO 43822 PH./FAX (614) 828-2204

> SURVEY DESCRIPTION FOR Richard Lacy PARCEL #1

PART OF PARCEL #10-08-41-31-000

Situated in Lot #17, Quarter Township #1, T-3-N, R-8-W, U.S.M.L., Cass Township, Muskingum County, Ohio. Being part of the lands conveyed to Richard and Ricky Lacy in Deed Book 998 page 368 of the Muskingum County deed records and being described as follows:

Beginning at a set iron pin at the intersection of the South line of State Route #16 with the West line of County Road #57 (Bottom Road) also being the Northeast corner of the Abandon Canal as conveyed to M. McBride (1077/484), being located 50.00 feet right of centerline station 348+11.86 of State Route #16;

thence, S.06<sup>°</sup>02'27"W. a distance 244.98 feet along the East line of said McBride lands to a set iron pipe;

thence, S.06°36'42"W. a distance of 80.12 feet to a set iron pipe;

- thence, S.83<sup>°</sup>03'11"E. a distance of 56.09 feet through the lands of R.& R. Lacy (998/368) to a set iron pipe on the East line of C.R. #57, also being the west line of R. Lacy (953/183);
- thence, N.05<sup>°</sup>06′50″E. a distance of 329.93 feet along the east line of said County Road to a set iron pipe on the South line of S.R. #16;
- thence, N.88°25′13"W. a distance of 50.10 feet along the South line of S.R. 16 to the point of beginning.

The above described parcel contains 0.396 acres, more or less, and is subject to all legal easements and right of ways. All set iron pipes are  $3/4" \times 30"$  pipes with plastic I.D. caps. North is based upon an assumed meridian.

Description Was prepared from an actual survey by Bowman & Associates, Stephen NOTORECORDABLE August 03, 1994.

DESCRIPTION APPROVED FOR AUDITORS TRANSFER 8-8-94

## BOWMAN & ASSOCIATES 59 SECOND STREET FRAZEYSBURG, OHIO 43822 PH./FAX (614) 828-2204

## SURVEY DESCRIPTION FOR Richard Lacy PARCEL #2

PART OF PARCEL #10-08-41-31-000

Situated in Lot #17, Quarter Township #1, T-3-N, R-8-W, U.S.M.L., Cass Township, Muskingum County, Ohio. Being part of the lands conveyed to Richard and Ricky Lacy in Deed Book 998 page 368 of the Muskingum County deed records and being described as follows:

Commencing at a set iron pin at the intersection of the South line of State Route #16 with the West line of County Road #57 (Bottom Road) also being the Northeast corner of the Abandon Canal as conveyed to M. McBride (1077/484), being located 50.00 feet right of centerline station 348+11.86 of State Route #16; thence, S.06°02'27"W. a distance of along the East line of said McBride lands to a set iron pipe; thence, S.06°36'42"W. a distance of 80.12 feet to a set iron pipe; thence, S.83°03'11"E. a distance of 271.88 feet, along the South line of the lands of R. Lacy (953/183) to a point on the Southeast corner of said Lacy lands, BEING THE POINT OF BEGINNING;

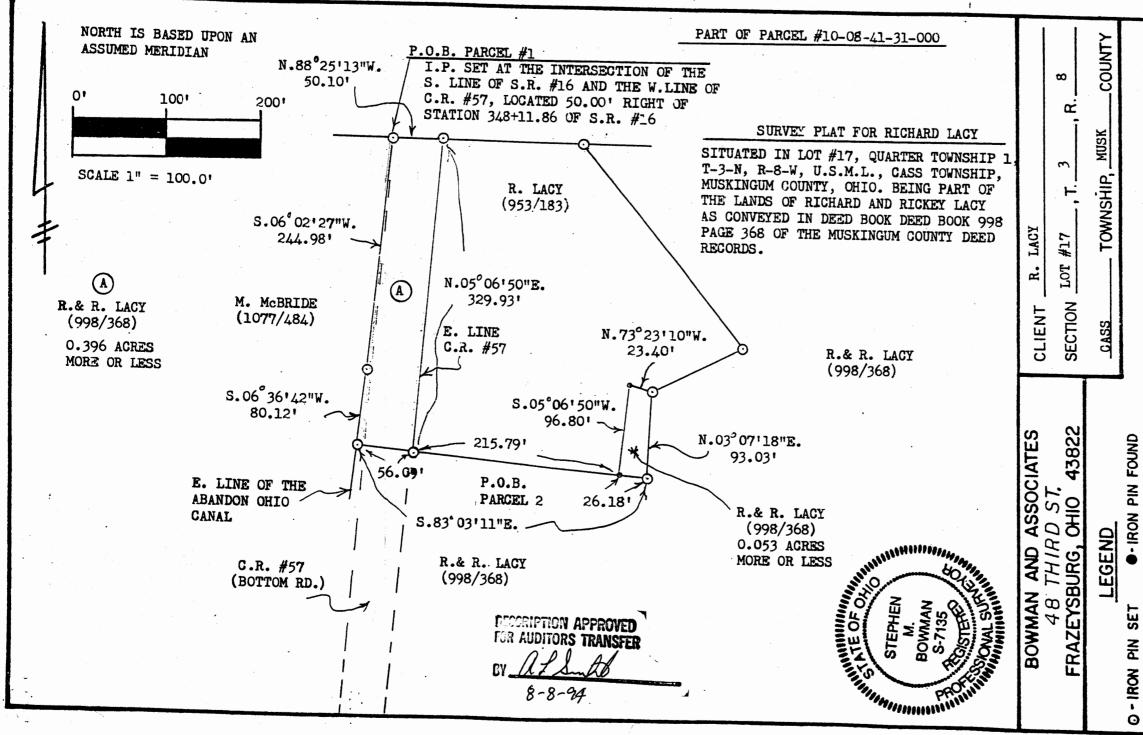
- thence, S.83°03'11"E. a distance of 26.18 feet through the lands of R.& R. Lacy (998/368) to a set iron pipe;
- thence, N.03'07'18"E. a distance of 93.03 feet through said R.& R. Lacy lands to a set iron pipe to a corner of afore said R. Lacy (953/183);
- thence, N.73<sup>2</sup>3'10"W. a distance of 23.40 feet along said R. Lacy lands to a point;
- thence, S.05°06'50"W. a distance of 96.80 feet along said R. Lacy lands to the point of beginning.

The above described parcel contains 0.053 acres, more or less, and is subject to all legal easements and right of ways. All set iron pipes are 3/4" x 30" pipes with plastic I propage. North is based upon an assumed meridian.

Description was prepared from an actual survey by Bowman & Associates, Stephen M. Bowman TPECCORDADEC 03, 1994.

· \* .....

DESCRIPTION APPROVED FOR AUDITORS TRANSFER 8894



• IE ON 8/94 SURVEY CONDUCTE OF MI M-9403 N Ņ 828 4 õ FOUND 1 FAX SPIKE HAND HAND PHONE, **RR/MINE** γqQ 10 ГJ ) - IRON PIN SET - RR/MINE SPIKE S - DOINT K STÉPH POINT 000

panel # ~ 10-08-41-31-000 ps Bottom pd

## SURVEY DESCRIPTION FOR Richard Lacy

**BOWMAN & ASSOCIATES** 

59 SECOND STREET FRAZEYSBURG, OHIO 43822 PH./FAX (614) 828-2204

## PART OF PARCEL #10-08-41-31-000

12

Situated in Lot #17, Quarter Township #1, T-3-N, R-8-W, U.S.M.L., Cass Township, Muskingum County, Ohio. Being part of the lands conveyed to Richard and Ricky Lacy in Deed Book 998 page 368 of the Muskingum County deed records and being described as follows:

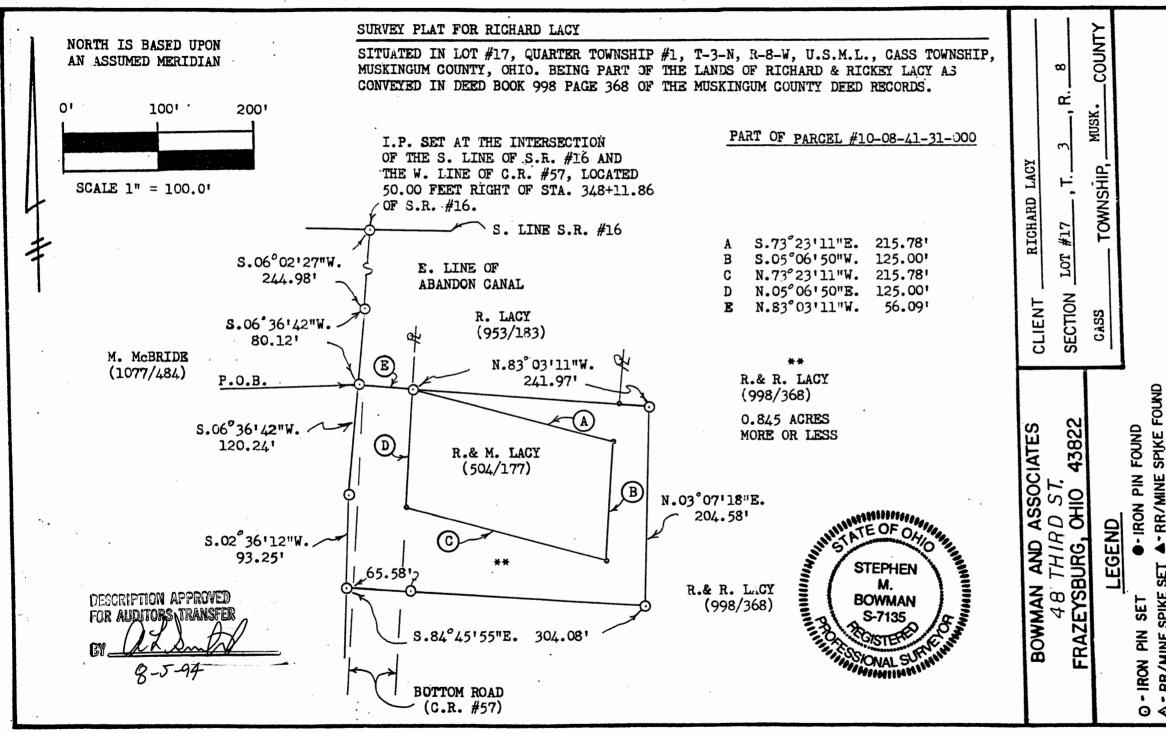
Commencing at a set iron pin at the intersection of the South line of State Route #16 with the West line of County Road #57 (Bottom Road) also being the Northeast corner of the Abandon Canal as conveyed to M. McBride (1077/484), being located 50.00 feet right of centerline station 348+11.86 of State Route #16; thence, S.06°02'27"W. a distance of along the East line of said McBride lands to a set iron pipe; thence, S.06°36'42"W. a distance of 80.12 feet to a set iron pipe, BEING THE POINT OF BEGINNING;

- thence, S.06'36'42"W. a distance of 120.24 feet along said McBride lands to a set iron pipe;
- thence, S.02<sup>°</sup>36'12<sup>m</sup>W. a distance of 93.25 feet along said McBride lands to a set iron pipe;
- thence, S.84<sup>\*</sup>45'55<sup>\*</sup>E. a distance of 304.08 feet through the lands of R.& R. Lacy (998/368) to a set iron pipe, passing a set iron pipe at 65.58 feet;
- thence, N.03°07'18"E. a distance of 204.58 feet through said Lacy lands to a set iron pipe;
- thence, N.83°03'11"W. a distance of 241.97 feet through said lacy lands and along the South line of the lands, now or formerly, owned by R. Lacy (953/183) to a set iron pipe on the East line of C.R. #57, also being the Northwest corner of the lands, now or formerly, owned by R.& M. Lacy (504/177);
- thence, S.73<sup>•</sup>23'11"E. a distance of 215.78 feet along the North line of said lacy lands to a point;
- thence, S.05°06'50"W. a distance of 125.00 feet along the East line of said lacy lands to a point;
- thence, N.73<sup>•</sup>23'11"W. a distance of 215.78 feet along the South line of said lacy lands to a point on the East line of C.R. #57;
- thence, N.05°06'50"E. a distance of 125.00 feet along the east line of said road to a set iron pipe;
- thence, N.83°03'11"W. a distance of 56.09 feet through R.& R. Lacy lands (998/368) and across the afore said county road to the point of beginning.

The above described parcel contains 0.845 acres, more or less, and is subject to all legal easements and right of ways. All set iron pipes are 3/4" x 30" pipes with plastic I.D. caps. North is based upon an assumed meridian.

Descripting a Corphared from an actual survey by Bowman & Associates, Stephen M. Bowman, P.S.#7135. August 03, 1994. NOT RECORDABLE

DESCRIPTION APPROVED FOR AUDITORS, TRANSFER 8-5-94



	I CERTIFY THIS DRAWING REPRESENTS A SURVEY CONDUCTED BY ME ON <u>8/03/94</u>	PHONE/FAX 614-828-2204
C - WW/ WINE OLIVE OF - WIN MINING	OFFICE COPY	PHONE/FA

**BOWMAN & ASSOCIATES 59 SECOND STREET** FRAZEYSBURG, OHIO 43822 PH./FAX (614) 828-2204

PArcel # - 10-08-41-31-000PS Bottom RD.

/ #10-08-71-08-000 (ALL)

D. . . . . . .

SURVEY DESCRIPTION FOR Richard Lacy PARCEL #3 AUDITORS PARCELS \*10-08-71-08-000 (ALL) \$10-08-71-09(ALL) #10-08-41-31-000 (REMAINING) Situated in Lots #17, of George adams subdivis (P.B. 2 Pg. 7) and lot #8 (P.B. 2 Pg. 6), Quarter Township #1, T-3-N, R-8-W, U.S.M.L., Cass Township, Muskingum County, Ohio. Being part of the lands conveyed to Richard and Ricky Lacy in Deed Book 998 page 368 of the Muskingum County deed records and being described as follows: and being described as follows:

Commencing at a stone found marking the Southeast corner of lot #18; thence, N.01°46'59"E. a distance of 1,465.32 feet along the east line of lot 18 to a set rebar on the South line of the Ohio Canal lands; thence, along the South line of the Ohio Canal lands the following 12 courses and distances, S.72°06'48"W. a distance of 298.22 feet to a set rebar; thence, S.73°17'02"W. a distance of 244.67 feet to a set rebar; thence, S.82°47'58"W. a distance of 97.62 feet to a set rebar; thence, S.72°56'48"W. a distance of 203.35 feet to a set rebar; thence, S.61°27'41"W. a distance of 116.92 feet to a set rebar; thence, N.73°15'34"W. a distance of 106.68 feet to a set rebar; thence, S.77°58'12"W. a distance of 203.50 feet to a set rebar; thence, S.89°12'31"W. a distance of 39.51 feet to a set rebar; thence, N.87°37'35"W. a distance of 358.35 feet to a point; thence, N.87°47'45"W. a distance of 211.02 feet to a point; thence, S.89°46'32"W. a distance of 200.10 feet to a point; thence, N.85°08'17"W. a distance of 279.46 feet to a point; thence, S.58°17'06"E. a distance of 99.59 feet to a set iron pipe on the Northeast corner of the lands, now or formerly, owned by R. lacy (953/183); thence, S.38°08'13"E. a distance of 268.90 feet, along said R. lacy lands to a set iron pipe, BEING THE POINT OF BEGINNING; 18 to a set rebar on the South line of the Ohio Canal lands; thence, along lacy lands to a set iron pipe, BEING THE POINT OF BEGINNING;

- thence, S.62°33'45"W. a distance of 107.40 feet along said R. Lacy lands to a set iron pipe;
- thence, S.03°07'18"W. a distance of 297.61 feet through the lands of R. & R. lacy (998/368) to a set iron pipe, passing a set iron pipe at 93.03 feet;
- thence, N.84 45'55 W. a distance of 304.08 feet through said of R. & R. lacy lands to a set iron pipe, on the East line of the abandon Ohio Canal to Dresden now claimed by M. McBride (1077/484), passing a set iron pipe at 238.50 feet;
- along the East line said McBride lands (formerly Ohio Canal lands) thence, the following 7 courses and distances, S.02°36'12"W. a distance of 106.76 feet to a set iron pipe;
- thence, S.03°34'42"W. a distance of 200.00 feet to a set iron pipe;
- thence, S.03°04'57"W. a distance of 600.00 feet to a set iron pipe;
- thence, S.02<sup>3</sup>6'12"W. a distance of 200.01 feet to a set iron pipe;
- thence, S.03<sup>15</sup>/57"W. a distance of 400.00 feet to a set railroad spike;
- thence, S.13°08'27"W. a distance of 161.43 feet to a set iron pipe;
- thence, S.03°01'37"W. a distance of 137.26 feet to a set railroad spike on the North line of the Conrail Railroad Corp.;
- thence, N.76°29'00"E. a distance of 1295.00 feet along the North line of said railroad lands to a to a point on the Southwest corner of the lands of R.& R. lacy (998/370) 1/2 interest and G. Lacy (376/073);
- thence, N.21 37'13"W. a distance of 1,952.41 feet along said lacy lands to the point of beginning.