

NOTE: Originally known as Cincinnati & Muskingum Valley Railroad. OFFICE COPY NOT RECORDABLE

REFERENCES

DR 1038-272 DR 1109-535 DR 756-108 Tax Map 10-08 Plat Book 2, Page 6

BASIS OF BEARING

Bearings are based on the centerline of .

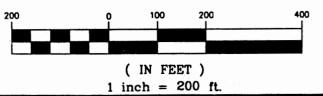
Dresden Road (CR-706) as being \$17.30'25"W.


PARCEL NO.

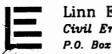
All of: 10-10-08-71-27 (±16.84 Acres)

DESCRIPTION APPROVED FOR AUDITOR'S TRANSFER BY 12-26-99

GRAPHIC SCALE







Linn Engineering, Inc.
Civil Engineering Consultants

740-452-7434

P.O. Box 2086 Zanesville, Ohio 43702-2086