17-26-02-01-006

MUSKINGUM RIVER PARTNERS LOT #2

Being a part of Lot 6 of Robert Underwood's Subdivision (Plat Book A-O, Page 53) located in Quarter Township 2, T1N, R7W, Falls Township, and being part of the lands conveyed to Muskingum River Partners, recorded in Deed Volume 1124, page 621 in Muskingum County, Ohio;

Commencing at the Northwest corner of Lot 6 of Robert Underwood's Subdivision (Plat Book A-O, Page 53) at a stone found, thence along the north line of Lot 6 South 87 degrees 05 minutes 53 seconds East 2449.87 feet to a railroad spike found in Linden Avenue; thence South 87 degrees 05 minutes 53 seconds East 8.22 feet to a railroad spike found in Linden Avenue on the west right of way of the Ohio Central Railroad; thence along the west right of way of the Ohio Central Railroad the following three courses:

- 1. South 12 degrees 54 minutes 07 seconds West 317.44 feet to a point;
- 2. North 77 degrees 05 minutes 53 seconds West 20.00 feet to a point;
- 3. South 12 degrees 52 minutes 43 seconds West 1815.58 feet to a railroad spike found in Linden Avenue;

thence leaving the west right of way of the Ohio Central Railroad South 87 degrees 08 minutes 57 seconds East 101.52 feet to an iron pin found on the east right of way of the Ohio Central Railroad; thence leaving east right of way of the Ohio Central Railroad and along the south line of a property owned by Z.Y.C. Investments (DR 1107-291) South 87 degrees 07 minutes 42 seconds East 521.17 feet to an iron pin set; thence leaving the south line of a property owned by Z.Y.C. Investments South 03 degrees 57 minutes 25 seconds East 171.21 feet, passing an iron pin set at 1.01 feet, the principle place of beginning for this parcel;

thence South 87 degrees 07 minutes 42 seconds East 370.02 feet to the low water mark of the Muskingum River, passing an iron pin set at 340.02 feet;

thence along the low water mark of the Muskingum River South 03 degrees 57 minutes 48 seconds East 231.65 feet to a point;

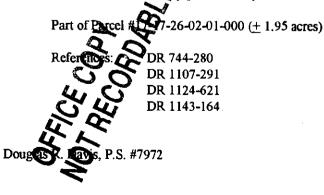
thence leaving said low water mark North 87 degrees 07 minutes 42 seconds West 370.05 feet to an iron pin set, passing an iron pin set at 30.00 feet;

thence North 03 degrees 57 minutes 25 seconds West 231.64 feet to the principle place of beginning, containing 1.95 acres, more or less, with 0.30 acres being in the 50' wide road right of way.


Iron pins set are 5/8 inch rebar, 30 inches long with yellow ID cap stamped DAVIS #7972.

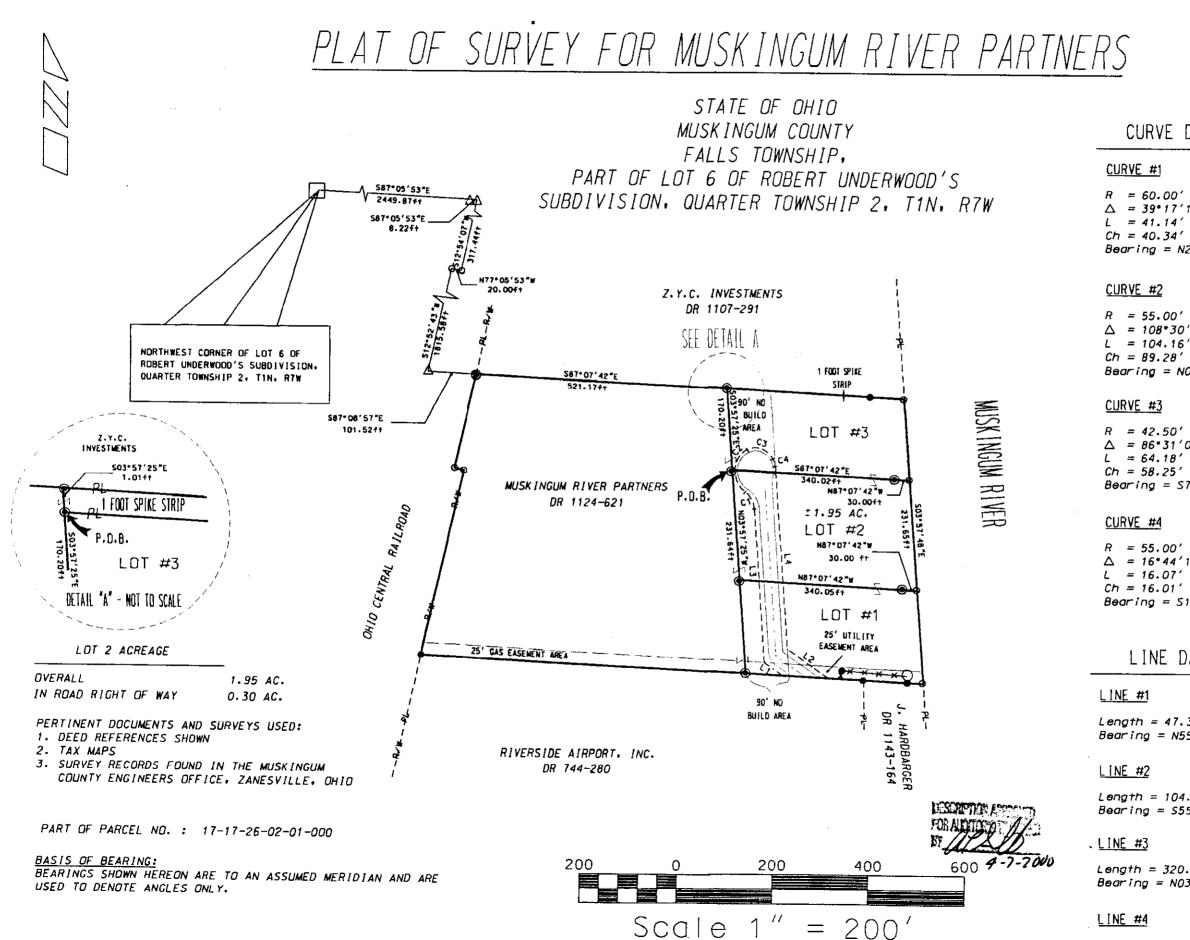
Subject to all legal right-of-ways, easements, restrictions, zoning regulations either written or implied and any pertinent facts disclosed from a full and accurate title search including railroad easements and right-of-ways.

This legal description prepared on April 04, 2000 by Douglas R. Davis, registered Surveyor No. 7972, and based on a field subcy performed by DADECO Engineering.



Date:





CURVE DATA

△ = 39•17'13" Bearing = N28"01'05"₩

△ = 108°30'44" Bearing = N01°57'38"E

△ = 86°31'03" Bearing = \$70°14'59"E

 $\Delta = 16^{\circ}44'16''$ Bearing = \$18°23'58"E

LINE DATA

Length = 47.33' Bearing = N55*31'33"W

Length = 104.08' Bearing = \$55*31'33"E

Length = 320.64' Bearing = N03°55'42"W

Length = 383.57'Bearing = \$03°55'42"E

