Z5-40-51-08-001 ADARIESS NIA

Survey for Chris Cover

Being a part of land conveyed to the First National Bank of Zanesville, Trustee from Lucile Porter as described in Deed Volume 1071 - Page 43 and recorded in the Muskingum County recorder's Office.

Located in lot 14, Township 1, Range 9, United States Military Lands, Hopewell Township, Muskingum County, Ohio and bounded and described as follows:

Commencing at an iron pin found at the South East corner of Lot 14, United States Military Lands;

thence along the South line of Lot 14, North 85 deg. 22 min. 28 sec. West 319.50 feet to an iron pin found;

thence North 56 deg. 50 min. 09 sec. East 176.74 feet to a point;

thence North 77 deg. 21 min. 49 sec. West 163.54 feet to an iron pin set and the point of beginning;

thence North 77 deg. 21 min. 49 sec. West 320.00 feet to an iron pin set;

thence North 12 deg. 38 min. 11 sec. East 320.00 feet to an iron pin set;

thence South 77 deg. 21 min. 49 sec. East 320.00 feet passing an iron pin found at 130.56 feet to an iron pin found;


thence South 12 deg. 38 min. 11 sec. West 320.00 feet to an iron pin set and the point of beginning containing 2.35 acres, more or less.

Iron pins set are 5/8 inch rebar 30 inches long with the identification caps (DADECO 56345). This legal description prepared by Douglas R. Davis Registered Surveyor No. 7972, based on field surveys in August 1998. The bearings in this description are for angle calculations only and are based on the South line of Lot 14 as being North 85 deg. 22 min. 28 sec. West.

Subject to all easements, right of ways, restrictions, reservations, ect. of record and those that maybe be implied.

Reference- Volume 1071, Page 43

DESCRIPTION APPROVED FOR AUDITOR'S TRANSFER



This description prepared for Lucile Porter for the purpose of granting an easement listed below to Chris Cover.

Description for Easement

Situated in the Township of Hopewell, County of Muskingum, State of Ohio: Being part of lot No. 14 and Lot 1 of the United States Military Lands, Township 1, Range 9, and more particularly described as follows:

Commencing at an iron pin found at the South East corner of Lot 14, United States Military Lands;

thence along the South line of Lot 14, North 85 deg. 22 min. 28 sec. West 319.50 feet to an iron pin found;

thence North 56 deg. 50 min. 09 sec. East 243.02 feet to an iron pin found; thence North 47 deg. 52 min. 50 sec. East 119.32 feet to an iron pin found;

thence North 43 deg. 00 min. 50 sec. East 72.97 feet to a railroad spike found in the center of Porter Orchard Road;

thence North 25 deg. 48 min. 24 sec. East 115.10 feet to the place of beginning; thence North West, along the south line of Linda Porter (Deed Vol. 1119, page

589) a distance of 341.71 feet to an iron pin found;

thence South West 30 feet to an iron pin set;


thence South East 334.69 feet (passing an iron pin set at 304.69 feet);

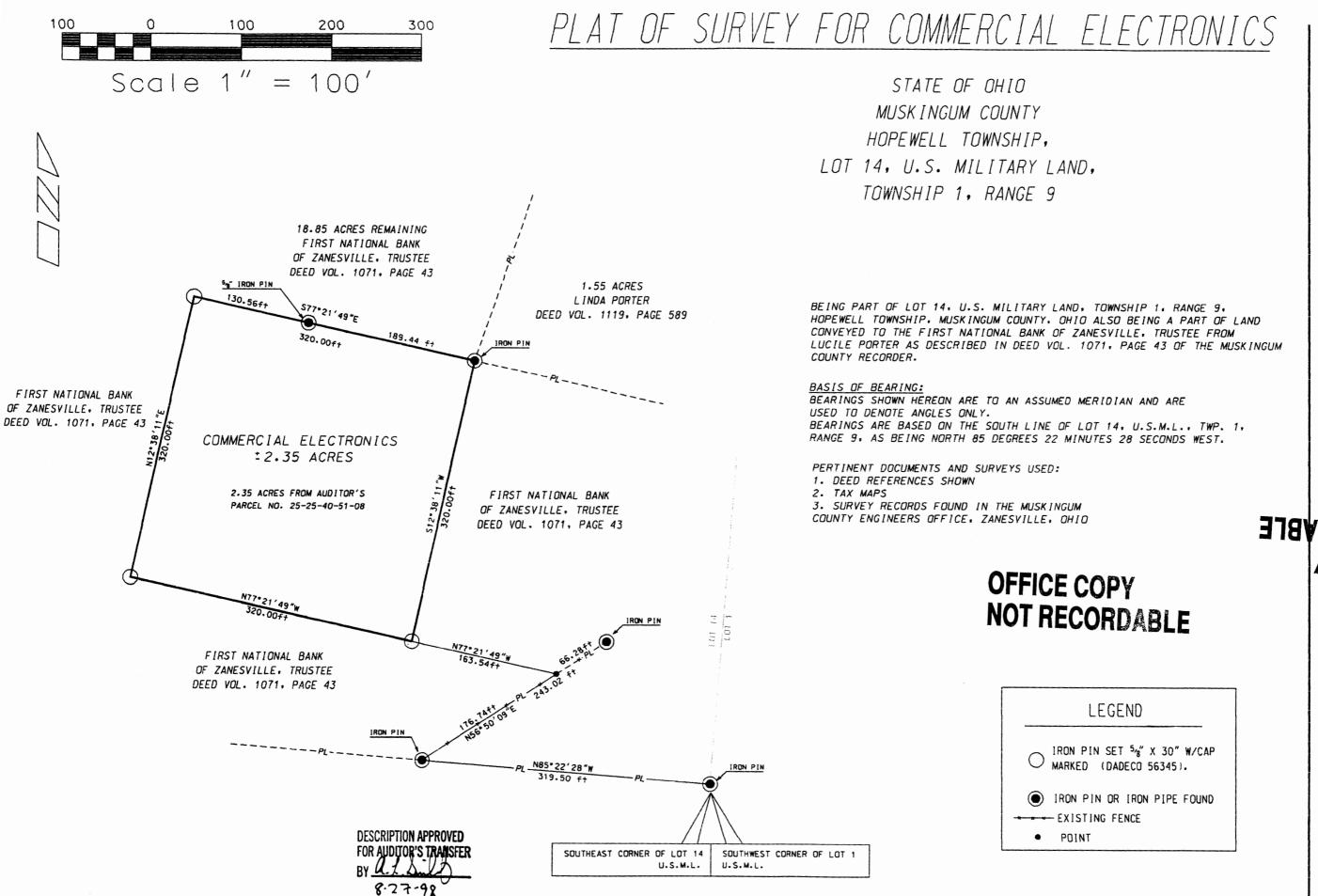
thence North East 30.81 feet to the point of beginning.

said easement is for egress to the 2.35 acre parcel of Chris Cover.

Said easement subject to all legal rights of ways, easements and or restrictions of record.

I certify to the best of my knowledge and belief the description to be correct as, prepared by me, this 20 day of August





I HERE BY CERTIFY THIS PLAT TO BE CORRECT

ENGINEERING

320 SKYLINE DRIVE

(740) 452-7262

ZANESVILLE. OHIO 43701

AS SURVEYED BY DADECO ENGINEERING AUGUST 26, 1998

OFO "WWWWWWWW DOUGLAS R. DAVIS #7972 ONAL **JIECOBDABLE** PSL# \$7972

DATE: AUGUST 26, 1998

COMMERCIAL ELECTRONICS PLAT OF SURVEY

DATE 08/26/98