25-75-01-18-003 6985 RIDGE RD

## Harley Kittle

Situated in the State of Ohio, County of Muskingum, Township of Hopewell, Township 18, Range 15, part of the Northeast Quarter of Section 1, bounded and described as follows:

Being part of Harley Kittle Vol. 1091, Page 150, Parcel No. 25-75-01-18-000.

Commencing at the Southeast Corner of the Northwest Quarter of Section 1; Thence South 84°42'00" East 1361.15 feet to a point; Thence South 83°38'08" East along Ridge Road 780.00 feet to a point the place of beginning; Thence along the split lines of Harley Kittle Vol. 1071, Page 150, the following 2 courses and distances: North 21°36'48" East 362.64 feet to an iron pin set passing an iron pin set at 25.00 feet, and South 83°38'08" East 275.00 feet to an iron pin set; Thence South 4°47'21" West along William Snider Vol. 1145, Page 37, 350.00 feet to a point on the North line of Ridge Road from which an iron pin found bears North 19°19'12" West 47.11 feet; Thence North 83°38'08" West 380.00 feet to the place of beginning containing 2.63 acres more or less:


Bearings are based on the South line of the Northeast Quarter of Section 1 bearing South 84°42'00" East.


Above description is based on the survey by R.L. Daniels, Registered Surveyor No. 5410, Dec. 7, 1999 and is intended for legal transfer of property described and does not intend to describe all or any easements of record nor encroachments unless otherwise indicated.

Reference: Vol. 1091, Page 150.

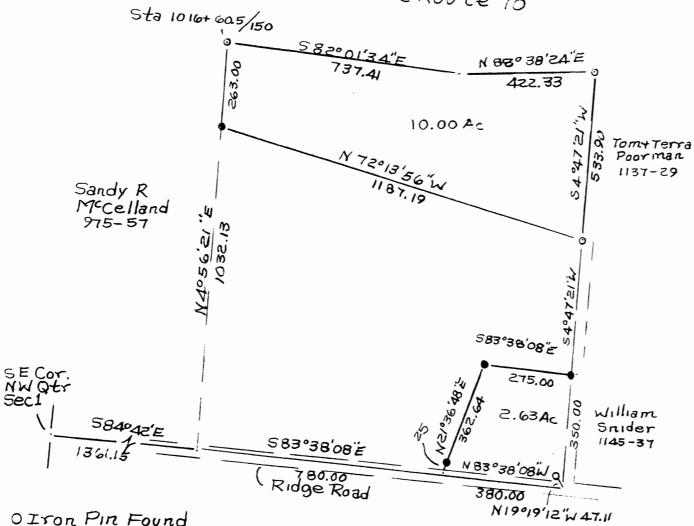
DESCRIPTION ASPROJED
FOR AUDITORS TRAJORER
BY

12-10-99





## State Route 70



## OIron Pin Found

• Iron Pin Set 5/8 Reinf Bar 30"Lg

Part of Harley Kittle Vol. 1091, Page 150, Par. No. 25-75-01-18-000 State of Ohio, County Of Muskingum, Twp. Of Hopewell, T. 18, R15, Sec. 1 R.L. Daniels Reg. Surr. 5410 12-9-99