## Michelle Wilson

Situated in the State of Ohio, County of Muskingum, City of Zanesville, Township 16, Range 14; bounded and described as follows:

Being all of Michelle Wilson Volume 1035, page 363, Parcel NO. 80-83-19-01-05-000. Being part of Lot 28 of Cliff Wood Addition to Zanesville Plat Book 1, page 198.499


Commencing at the Northeast corner of Lot 28; (Intersection of Prospect Avenue and Oak State) Thence South 21°10′00" East along Oak Ave 48.00 feet to an iron pin set the place of beginning; Thence continuing South 21°10′00" East along Oak Ave. 48.00 feet to an iron pin set; Thence leaving Oak Ave South 59°44′58" West along C. Tabler Volume 969, page 351 133.75 feet to an iron pin set on the East line of a private Alley Thence North 02°15′00" East along said alley 19.80 feet to an iron pin set; Thence leaving alley North 46°31′51" East along E.M. Norris Volume 770, page 60 134.25 feet to the place of beginning containing 0.09Acres more or less.

Bearings are based on the North line of Lot 28 bearing South 8895000" East.

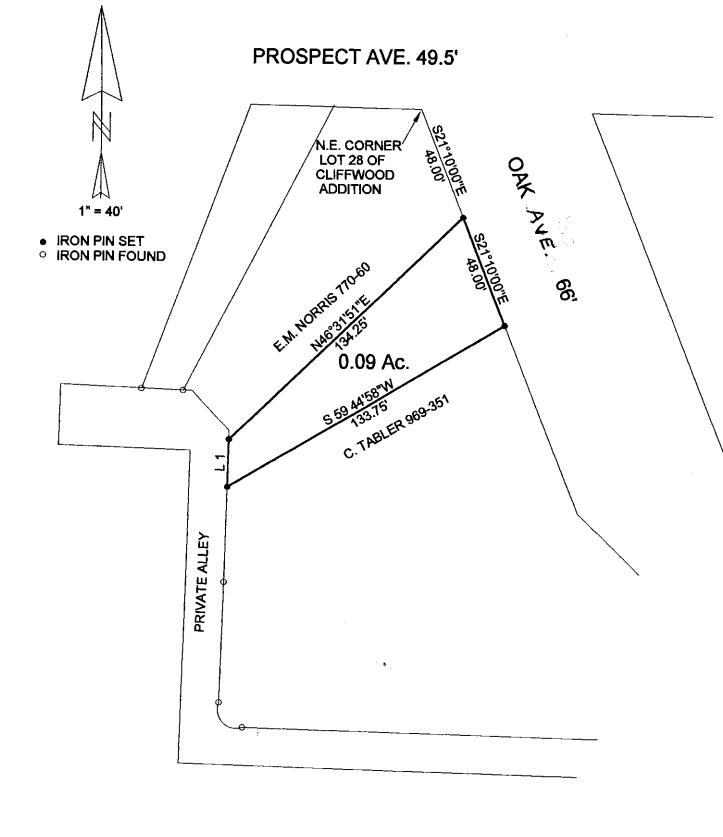
Above description is based on a survey by R.L. Daniels, Registered Surveyor NO. 5410, October 28, 2004, and is intended for the legal transfer of property described and does not intend to describe all or any easements of record nor encroachments unless otherwise indicated.

Iron pins set are NO. 5 reinforced bars 30 inches long with plastic ID caps.


OFFICE COPY 035, page 363 NOT RECORDABLE








Line 1 Bearing N2°15'00"E Distance 19.80'





## MICHELLE WILSON

ALL OF PARCEL No. 80-83-19-01-05-000 DEED VOL. 1035, PG. 363 Part of Lot 28 of Cliffwood Addition to Zanesville. Plat Book 1, Pg198-199 State of Ohio, Muskingum County City of Zanesville.

10-28-04NOT RECORD AND SUIV.5410