

## L. Peter Dinan & Associates

## 27 South Sixth Street

P. O. Bax 55, Zanesville, Ohio 43701

SURVEYING & MAPPING

Zanesville Cold Storage Company, Inc.
Description For Conveyance

PARCEL ONE:

Situated in the State of Ohio, County of Muskingum, City of Zanesville.

Being a part of 7 and 8 in Square 6 of the Plat of Zanesville as recorded in Plat Book A-O, Page 5 and all of Lot 3 and a part of Lot 2 of Vanhorne's Subdivision of a part of Square 6 and recorded in Plat Book 1, Page 51 bounded and described as follows:

Beginning at a drill hole in a concrete sidewalk at the southwest corner of Lot 8 in Square 6; thence along the west line of Second Street north 120 feet to the south line of a 16.50 foot alley; thence along the south line of said alley south 89 degrees 42 minutes east 98.66 feet to an iron pin on the north line of Lot 2 of Vanhorne's Subdivision and being 4.66 feet east of the northwest corner of said Lot 2; thence south parallel to and 4.66 feet east of the west line of Lot 2 a distance of 120 feet to a drill hole in the concrete walk on the north line of Main Street; thence along the north line of Main Street morth 89 degrees 42 minutes west 98.66 feet to the place of beginning.


Being all of parcel numbers #80-81-68-01-17-000, 80-81-68-01-19-000, 80-81-68-01-20-000, 80-81-68-01-21-000, 80-81-68-01-22-000,

PARCEL TWO:

Situated in the State of Ohio, County of Muskingum, City of Zanesville.

Being a part of Lots 14, 15 and 16 in Square 6 of the City of Zanesville as recorded in Plat Book A-O, Page 5 bounded and described as follows:

Beginning at the northeast corner of a brick building on Lot 16 that is 65 feet north of the southeast corner of said Lot 16; thence north 89 degrees 42 minutes west 44 feet to a point; thence north 1.0 feet to a point; thence north 89 degrees 42 minutes west 20.16 feet to a point; thence north 30.50 feet to an iron pin; thence north 89 degrees 42 minutes west 49.84 feet to an iron pin; thence north 10 feet to a iron pin; thence north 89 degrees 42 minutes west 18 feet to an iron pin on the east line of Beech Alley; thence along the east line of said



## L. Peter Dinan & Associates

27 South Sixth Street

P. O. Box 55, Zanesville, Ohio 43701

SURVEYING & MAPPING

alley north 62 feet to a drill hole in concrete; thence south 89 degrees 42 minutes east 132 feet to a drill hole in a concrete walk on the west line of Third Street; thence along the west line of Third Street south 103.50 feet to the place of beginning.

Being all of Parcel #80-81-68-01-09-000.

PARCEL THREE;

Situated in the State of Ohio, County of Muskingum, City of Zanesville.

Being a part of Lots 1, 2, 3, 4, 5 and 6 in Square 6 of the City of Zanesville as recorded in Plat Book A-O, Page 5 and all of Lots 4 and 5 in Vanhorne's Subdivision as recorded in Plat Book 1, Page 51 and a part of Fountain Alley as was vacated by Ordinance No. 5531, bounded and described as follows:

Beginning at an iron pin found at the northeast corner of Lot 1 in Sqnare 6; thence along the west line of Beech Alley south 423.90 feet to a nail driven in concrete; thence along the north line of a 16.50 foot alley north 89 degrees 42 minutes west 140 feet to a drill hole in a concrete curb on the east line of Second Street; thence along the east line of Second Street north 245.55 feet to an iron pin; thence north 28 degrees 15 minutes east 43.80 feet to a point; thence north 70 degrees 50 minutes east 13.11 feet to a point; thence north 44 degrees 11 minutes 49 seconds east 1.77 feet to a point; thence north 89 degrees 42 minutes west 6.65 feet to a point; thence north 39 degrees 54 minutes 21 seconds east 65.94 feet to an iron pin; thence north 48.20 feet to an iron pin; thence south 89 degrees 42 minutes east 13 feet to an iron pin; thence north 35 feet to an iron pin on the south line of Market Street; thence along the south line of Market Street south 89 degrees 42 minutes east 57 feet to the place of beginning.

Being all of Parcels #80-81-68-01-23-000, #80-81-68-01-24-000, #80-81-68-01-25-000, #80-81-68-01-26-000, #80-81-68-01-27-000, #80-81-68-01-28-000, #80-81-68-01-44-000.

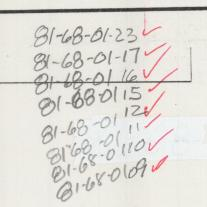
This description written from a survey made by L. Peter Dinan, Registered Surveyor #5451, August 15, 1994.

OFFICE COPY NOT RECORDABLE

DESCRIPTION APPROVED FOR AUDITORS TRANSFER

8-18-99

MARKET STREET




1=40

5.89°42'E. 57 N.44° 11' 49 "E. 1.77"

FOUNTAN ALLEY (VACATED ORD. NO. 5531)

SQUARE 6





5.89°42'E. 132" N. 89 42 W. 49.84

AND IS OUTSIDE 500 YEAR FLOODPLAIN. REF. FIRM COMMUNITY PANEL NUMBER 390427-0005F SEPT. 5, 1990

NOTE : THE AREA SHOWN ON THIS PLAT IS IN FLOOD ZONE X

I. HEREBY CERTIFY TO B.E. PRODUCTS, INC. THAT THIS PLAT CORRECTLY REPRESENTS A SURVEY MADE BY ME. DATE: AUGUST 251994

L. PETER DINAN REGISTERED SURVEYOR #5451

MAIN STREET

DESCRIPTION APPROVED FOR AUDITORS TRANSFER

ZANESVILLE COLD STORAGE COMPANY, INC.
PART OF LOTS 1,2,3,4,5,6,7,8,14,15,16 IN SQUARE SIX
CITY OF ZANESVILLE MUSKINGUM COUNTY OHIO AUGUST 12,1994

