4518 OLD RIVER PD

Situated in the Southeast Quarter of Section 9 in the 1st Quarter of Township Market Parket West of the Congress Lands, Brush Creek Township, Muskingum County, Olmo Cheingal of the property conveyed to Owens-Corning Fiberglas Corporation by a deed recorde \$87, page 48, Auditor's Parcel #08-10-01-07-000 and 1-1 follows: follows:

Beginning for a point of reference at a point marking the Southwest corner of the Southeast Quarter of the Southeast Quarter of the aforementioned Section 9;

thence North 00° 00' 00" East, along the West line of the Southeast Quarter of the Southeast Quarter of said Section 9, a distance of 65.98 feet to a point;

thence North 87° 05' 00" East, along the centerline of a railroad right of way as conveyed to The Baltimore and Ohio Railroad Company by a deed recorded in Deed Book 548, page 273, a distance of 40.05 feet to a point;

thence North 00° 00' 00" East, along the West line of a tract conveyed to The Ohio Power Company as Parcel #5, Tract 3 of a deed recorded in Deed Book 253, page 546, a distance of 85.11 feet to a concrete monument found;

thence North 86° 54' 12" East, along the North line of said The Ohio Power Company tract, a distance of 249.58 feet to an iron pin set, being the true place of beginning of this tract;

thence North 06° 07' 08" West, along the East line of a tract conveyed to Danny R. and Kristy L. Quinn by a deed recorded in Deed Book 1117, page 611 and passing an iron pin set at 166.19 feet, a total distance of 266.19 feet to a point;

thence North 82° 33' 00" East, along the South low water line of the Muskingum River, a distance of 129.64 feet to a point;

thence South 00° 06' 05" West, along the West line of a tract conveyed to Willis Leon Clapper by a deed recorded in Deed Book 568, page 878 and passing a ³/₄ inch pipe found at 54.60 feet, a total distance of 276.09 feet to a ¾ inch pipe found;

thence South 86° 54' 12" West, along the North line of the aforementioned The Ohio Power Company tract, a distance of 99.83 feet to the place of beginning.

Containing 0.7119 acres, subject to any valid and existing restrictions, leases or other conditions of record.

Also subject to the following described easement for ingress and egress:

Situated in the Southeast Quarter of Section 9 in the 1st Quarter of Township 11 North, Range 13 West of the Congress Lands, Brush Creek Township, Muskingum County, Ohio and being further bounded and described as follows:

Beginning for a point of reference at a point marking the Southwest corner of the Southeast Quarter of the Southeast Quarter of the aforementioned Section 9;

thence North 00° 00' 00" East, along the West line of the Southeast Quarter of the Corner of the Corner of Said Section 9, a distance of 65.98 feet to a point;

thence North 87° 05' 00" East, along the centerline of a railroad right of was Baltimore and Ohio Railroad Company by a decision of 40 05 feet.

distance of 40.05 feet to a point;

thence North 00° 00' 00" East, along the West line of a tract conveyed to The Ohio Power Company as Parcel #5, Tract 3 of a deed recorded in Deed Book 253, page 546, a distance of 85.11 feet to a concrete monument found;

thence North 86° 54' 12" East, along the North line of said The Ohio Power Company tract, a distance of 249.58 feet to an iron pin set, being the true place of beginning of this easement description;

thence North 06° 07' 08" West, along the East line of a tract conveyed to Danny R. and Kristy L. Quinn by a deed recorded in Deed Book 1117, page 611, a distance of 20.03 feet to a point;

thence North 86° 54' 12" East, through the aforementioned Owens-Corning Fiberglas Corporation tract, a distance of 102.00 feet to a point;

thence South 00° 06' 05" West, along the West line of a tract conveyed to Willis Leon Clapper by a deed recorded in Deed Book 568, page 878, a distance of 20.03 feet to a ¾ inch pipe found;

thence South 86° 54' 12" West, along the North line of the aforementioned The Ohio Power Company tract, a distance of 99.83 feet to the place of beginning.

Also to be conveyed herewith is an easement for ingress and egress over the following described tract:

Situated in the Southeast Quarter of Section 9 in the 1st Quarter of Township 11 North, Range 13 West of the Congress Lands, Brush Creek Township, Muskingum County, Ohio and being further bounded and described as follows:

Beginning for a point of reference at a point marking the Southwest corner of the Southeast Quarter of the Southeast Quarter of the aforementioned Section 9;

thence North 00° 00' 00" East, along the West line of the Southeast Quarter of the Southeast Quarter of said Section 9, a distance of 65.98 feet to a point;

thence North 87° 05' 00" East, along the centerline of a railroad right of way as conveyed to The Baltimore and Ohio Railroad Company by a deed recorded in Deed Book 548, page 273, a distance of 40.05 feet to a point;

thence North 00° 00' 00" East, along the West line of a tract conveyed to The Ohio Power Company as Parcel #5, Tract 3 of a deed recorded in Deed Book 253, page 546, a distance of 85.11 feet to a concrete monument found, being the true place of beginning of this easement description;

thence continuing North 00° 00' 00" East, along the West line of a tract conveyed to Harold and Genevieve Goodrich by a deed recorded in Deed Book 753, page 159, a distance of 20.03 feet to a point;

thence North 86° 54' 12" East, through the aforementioned Goodrich tract and through a tract conveyed to Danny R. and Kristy L. Quinn by a deed recorded in Deed Book 1117, page 611, a distance of 247.44 feet to a point;

thence South 06° 07' 08" East, along the East line of said Quinn tract, a distance of 20.03 feet to an iron pin set;

thence South 86° 54' 12" West, along the North line of the aforementioned The Ohio Power Company tract, a distance of 249.58 feet to the place of beginning.

Also to be conveyed herewith is an easement for ingress and egress over the following described tract:

Situated in the Southeast Quarter of Section 9 in the 1st Quarter of Township 11 North, Range 13 West of the Congress Lands, Brush Creek Township, Muskingum County, Ohio and being further bounded and described as follows:

Beginning for a point of reference at a point marking the Southwest corner of the Southeast Quarter of the Southeast Quarter of the aforementioned Section 9;

thence North 00° 00' 00" East, along the West line of the Southeast Quarter of the Southeast Quarter of said Section 9, a distance of 65.98 feet to a point;

thence North 87° 05' 00" East, along the centerline of a railroad right of way as conveyed to The Baltimore and Ohio Railroad Company by a deed recorded in Deed Book 548, page 273, a distance of 40.05 feet to a point;

thence North 00° 00' 00" East, along the West line of a tract conveyed to The Ohio Power Company as Parcel #5, Tract 3 of a deed recorded in Deed Book 253, page 546, a distance of 85.11 feet to a concrete monument found;

thence North 86° 54' 12" East, along the North line of said The Ohio Power Company tract, a distance of 249.58 feet to an iron pin set;

thence North 06° 07' 08" West, along the East line of a tract conveyed to Danny R. and Kristy L. Quinn by a deed recorded in Deed Book 1117, page 611, a distance of 166.19 feet to an iron pin set, being the true place of beginning of this easement description;

thence South 82° 33' 00" West, through said Quinn tract, a distance of 10.00 feet to a point;

thence North 06° 07' 08" West, continuing through AdQuinn tract, a distance of 100.00 feet to a point;

OFFICE CORDAN Tract, a distance of 100.00 feet to

thence North 82° 33' 00" East, along the South low water line of the Muskingum River, a distance of 10.00 feet to a point;

thence South 06° 07' 08" East, along the East line of said Quinn tract, a distance of 100.00 feet to the place of beginning.

The bearings and tie-in courses used in this description are based on the bearings in the deed to Danny R. and Kristy L. Quinn as recorded in Deed Book 1117, page 611. Pertinent documents are all deeds mentioned, tax map, a survey plat prepared by John R. Marshall, Reg. Surv. #5307, dated April 18, 1969, and the Right-of-Way Track Map for the Ohio and Little Kanawha Railroad Co. All iron pins described as set are 5/8 inch diameter, 30 inches long, solid reinforcing bars with plastic identification caps. All mention of Deed Books refer to records on file in the Muskingum County Recorder's Office.

This description was prepared. Harold W. Hitchens, Jr., Registered Surveyor #6751, from an actual field survey made of er my supervision during December of 2000.

Hitchens & Associates

Harold W. Hitchens, Jr., Reg. Surv. #6/51

December 09, 2000

JN #1974-09-00

CRIPTION APPROVED
ADDITOR'S TRANSFER

12-13-2000

HITCHENS, JF

ALTA/ACSM LAND TITLE SURVEY

Owens Corning

Situated in the S.E. Qtr. of Sec. 9 in the 1st Qtr. of Twp. 11 N, Rng. 13 W, Congress Lands Brush Creek Township, Muskingum County, Ohio

Muskingum River

−Flag Pole

Boat Ramp

Garage

151

20' Easement for

Ingress & Egress

D.B. 566 - 991

D.B. 580 - 938

1 vel

N.82° 34' E. 129.64' (Deed) N.82° 33' 00" E. 129.64' (Deed)

Picnic Shelter

0.7119 Acres

- Wood Sign,

S.86° 54' 12" W. 99.83' (Measured)

S.87° 04' " W. 100.00' (Deed)

4" x 4" Wood Posts

Wood Frame

18.4"

Wayne Township, Muskingum County Brush Creek Township, Muskingum County

- South Low Water Line

Willis Leon Clapper

568-878

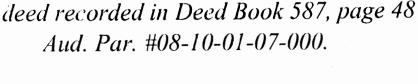
20' Easement for

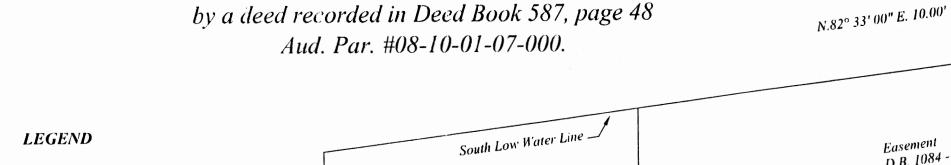
Ingress & Egress D.B. 580 - 938

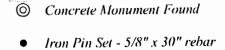
S.87° 04' 00" W. 300.10'

100 Year Flood

Being all of the property conveyed to Owens-Corning Fiberglas Corporation by a deed recorded in Deed Book 587, page 48







o Iron Pin Found - 3/4" pipe (unless shown otherwise)

with plastic identification cap



The Ohio Power Company

274 - 36


R.

40.051 N.87° 05' E.

S.W. Cor., S.E. Qtr.

S.E. Qtr., Sec. 9

(Deed)





N.00° 00' 00" E.

20' Easement for - Ingress & Egress

99.04

Danny R. & Kristy L. Quinn 1117-611

N. 86° 54′ 12″ E. 247.44′

Easement D.B. 1084 -

S.82° 33' 00" W. 10.00'

100 Year Flood -

N. 86° 54' 12" E. 249.58' (Measured) N. 87° 04' E. 250.00' (Deed)

> The Ohio Power Company 253 - 546

Parcel #5, Tract 3

The Baltimore and Ohio Railroad Company

548 - 273

C/L Right-of-Way

Sec. 12, Twp. 11 N, Rng. 13 W, Congress Lands Brush Creek Township, Muskingum County

Brush Creek Township, Muskingum County

Sec. 9, Twp. 11 N, Rng. 13 W, Congress Lands

FLOOD HAZARD DESIGNATION

GRIPTION APPROVED

FOR AUDITOR & TRANSFER

12-13-2000

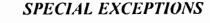
The property shown hereon is in Flood Hazard Zone AE as shown on map # 390425 0160C of the Flood Insurance Rate Maps prepared by the Federal Emergency Management Agency dated June 03, 1988.

BEARING REFERENCE

The bearings shown on this plat are based on the h arings in the deed to Danny R. & Kristy L. Cuain as recorded in Deed Book 1117, page 611.

PERTINENT DOCUMENTS

Pertinent documents are all deeds shown, tax map, a survey plat prepared by John R. Marshall, Reg. Surv. #5307, dated April 18, 1969, and Right-of-Way Track Map for the Ohio and Little Kanawha Railroad Co.



- 9.) Easement for Ingress & Egress, D.B. 580 938; shown
- 10.) Easement for Ingress & Egress, D.B. 566 991; shown
- 11.) Easement, D.B. 460 133; not shown-blanket easement
- 12.) Mineral & Incidental Rites, D.B. 501 180 & D.B. 780 203; not shown
- 13.) Conditions & Mineral Rights, D.B. 501 180; not shown

SURVEYOR'S CERTIFICATE

To: Lawyers Title Insurance Corporation

This is to certify that this map or plat and the survey on which it is based were made (i) in accordance with "Minimum Standard Detail Requirements for ALTA/ACSM Land Title Surveys," jointly established and adopted by ALTA, ACSM, and NSPS in 1997, and includes Items 1 thru 4, 6, 7a, 8 & 10 of Table A thereof, and (ii) pursuant to the Accuracy Standards (as adopted by ALTA and ACSM and in effect



S-6751

on the date of this certification) of an Suburban Survey.