

H. Scott Harmon

Professional Land Surveyor

55 Margaret Lane ~ Granville, Ohio 43023 ~740-587-2989 FAX 740-587-2865

DESCRIPTION OF 35.295 ACRE TRACT

12/28/09

Situated in the State of Ohio, County of Muskingum, Township of Jackson, and being located in Section Sixteen (16) in Township Three (3) of Range Nine (9), Of the U.S. Military Lands, and being part of the same parcel conveyed to Randall & Stacy Holland (as shown in D.B. 2049 page 364), and being more particularly described as follows:

Commencing for reference at a stone found marking the Northeast corner of the Southwest Quarter of said Section Sixteen (16), and being the TRUE POINT OF BEGINNING;

thence with the West line of a 57.22 acre tract conveyed to Keith and Monique Keegan (as shown in D.B. 2055 page 902), South 11 degrees 14' 53" West, a distance of 1303.66 feet to an Iron pipe (found);

thence with the West line of a 61.281 acre tract, conveyed to Baughman Park Ltd. (as shown in D.B. 2183 page 100), South 12 degrees 53'43" West, a distance of 285.59 feet to an iron pipe (found);

thence with a new line crossing said Holland Parcel, and being the North line of a 0.920 acre tract, conveyed to Ohio Oil Gathering Corporation II (as shown in, page), North 50 degrees 13' 50" West, a distance of 409.46 feet, passing an iron pipe {found} at 373.23 feet
thence with the center of State Route 586 (also known as Black Run Road), the following Eighteen (18) courses, North 04 degrees 59° 25° East, a distance of 59.23 feet to a point;
thence North 01 degrees 28' 51" East, a distance of 73.69 feet to a point;
thence North 00 degrees 39" 23" East, a distance of 75.37 feet to a point;
thence North 02 degrees 14' 16" West, a distance of 71.66 feet to a point;
thence North 07 degrees 37' 22" West a distance of 122.12 feet to a point;
thence North 12 degrees 27' 18" West a distance of 45.96 feet to a point;
thence North 15 degrees 59' 47" West a distance of 91.62 feet to a point;

thence North 21 degrees 06' 25" West a distance of 70.10 feet to a point;

thence North 25 degrees 09' 26" West a distance of 76.12 feet to a point;

thence North 29 degrees 55' 29" West a distance of 70.68 feet to a point;

thence North 35 degrees 06' 24" West, a distance of 81.89 feet to a point;

thence North 37 degrees 53' 51" West a distance of 301.91 feet to a point;

thence North 31 degrees 32' 42" West a distance of 36.03 feet to a point;

thence North 25 degrees 37° 15" West a distance of 59.33 feet to a point;

thence North 18 degrees 12' 08" West a distance of 90.47 feet to a point;

thence North 13 degrees 35' 38" West a distance of 74.80 feet to a point;

thence North 11 degrees 27' 54" West a distance of 166.91 feet to a point;

thence North 10 degrees 33' 18" West a distance of 111.77 feet to a point;

thence with the South line of a 1.86 acre tract conveyed to Earl & Sondra Paazig (as shown in D.B. 1016 page 131), South 76 degrees 46' 00" East, a distance of 153.12 feet, passing an iron pipe (found) at 41.21 feet, to an iron pipe (found);

thence South 76 degrees 34' 59" East, a distance of 65.21 feet to an iron pipe (found).

thence with the East line of said 1.86 acre tract, North 09 degrees 09' 41" East, a distance of 330.77 feet to an iron pipe {found};

thence with the South line of a 5.29 acre tract conveyed to Stephanie King and Travis Spencer (as shown in Deed Volume 1517, Page 721) North 84 degrees 18' 31" East, a distance of 156.02 feet to an iron pipe {found};

thence with the East line of said 5.29 agre tract, North 21 degrees 15' 03" West, a distance of 20.03 feet to an iron pipe (found);

thence with the South line of a 68-28 acre tract conveyed to Joseph Randall (as shown in Deed Volume 568, Page 850). North 84 degrees 34' 10" East a distance of 874.90 feet to an iron pipe (found);

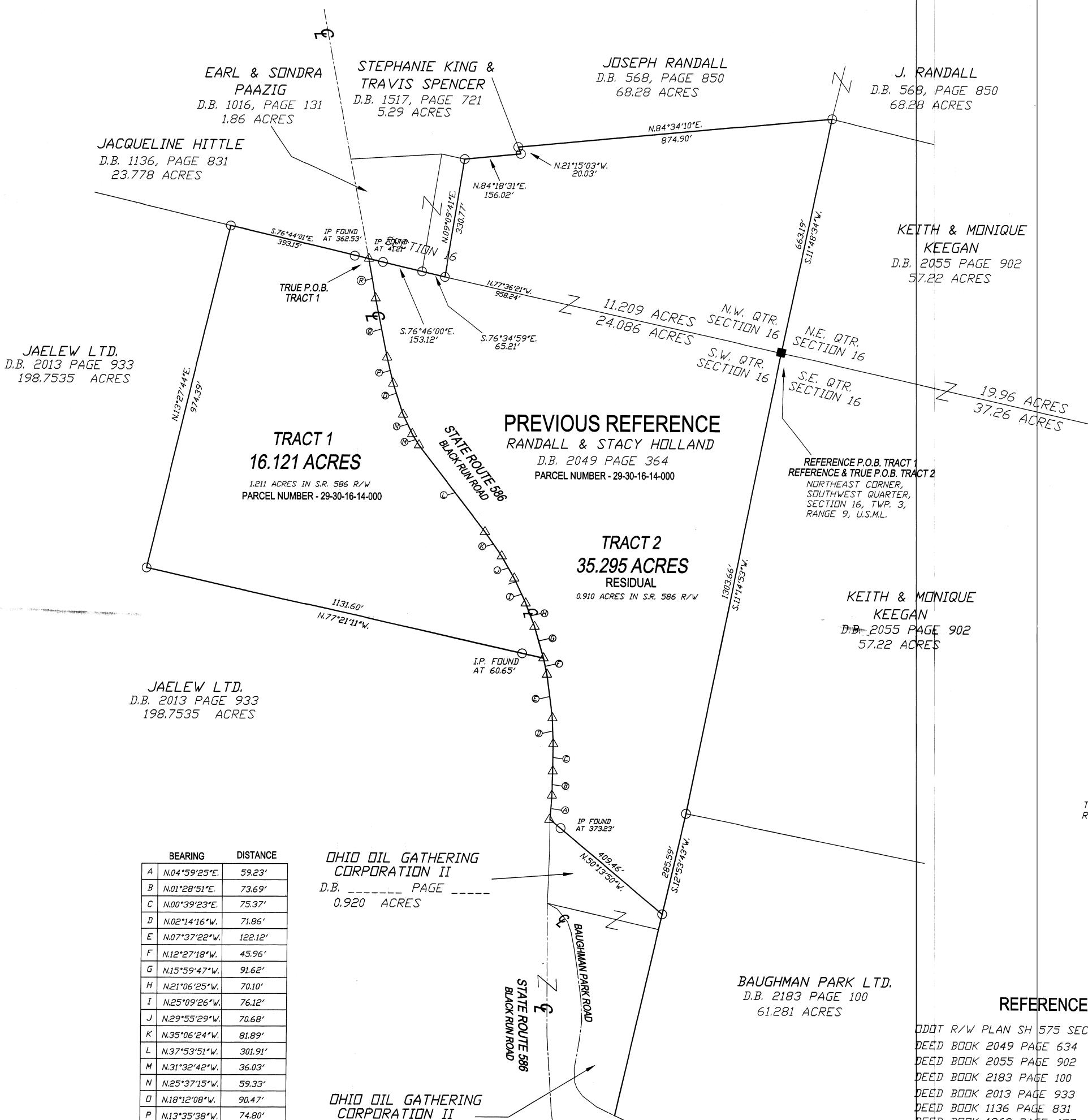
thence with the West line of said 57.22 acre tract. South 11 degrees 48' 34" West, a distance of 663.19 feet to the True Point of Beginning containing 35.295 acres (Residual).

Part of parcel # 29-30-16-14-000, 0.910 acres in State Route 586 right of way.

Subject, however to any/all legal easements, setbacks, restrictions and right-of-ways of record. This description is based on an actual survey completed in August 2005 by the Harmon Surveying Company. Bearings are based on the East line of a parcel conveyed to Albert and Narcissa Osborn, (as shown in Deed Volume 1134, Page 172), as being South 13 degrees 15' 58" West. Iron pipes that are set are 30" in length x 3/4" OD with a plastic cap marked "HARMON PS 7659". All deed references are recorded with the Muskingum County Recorders Office







D.B. 2145 PAGE 259

2.350 ACRES

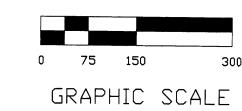
Q | N.11°27′54°W. |

R N.10°33'18"W.

166.91′

111.77′





1'' = 150'

DATE: 11/24/09 REV.: 12/28/09 JOB NUMBER: 2913 SCALE: 1" = 150' DRAFTING: HSH

BOUNDARY SURVEY FOR: HOLLAND

SYMBOL LEGEND

STONE FOUND

FENCE POST

SURVEY NAIL SET

△ CALCULATED POINT
○ IRON PIPE FOUND

30" x 3/4" [].D. IR[]N PIPE SET, w/ ID CAP MARKED "HARM[]N PS7659"

SUBJECT TO ALL EASEMENTS OF RECORD

THIS PLAT IS BASED ON AN ACTUAL FIELD SURVEY BY H. SCOTT HARMON, PROFESSIONAL SURVEYOR IN SEP. 2009.

SITUATED IN THE STATE OF OHIO, COUNTY OF MUSKINGUM, TOWNSHIP OF JACKSON, AND BEING LOCATED IN SECTION SIXTEEN (16) IN TOWNSHIP THREE (3) OF RANGE NINE (9), OF THE U.S. MILITARY LANDS, AND BEING THE SAME PARCEL AS SHOWN IN DEED BOOK 2049 PAGE 364, MUSKINGUM COUNTY RECORDERS RECORDS.

BEARING ARE BASED ON THE WEST LINE OF SUBJECT PROPERTY AS BEING SOUTH 13 DEGREES 27' 44" WEST, AS SHOWN IN D.B. 1983, PAGE 332 OF THE MUSKINGUM COUNTY RECORDER'S RECORDS.

PARCEL NUMBER - 29-30-16-14-000

TRACT 1 - 1.211 ACRES IN S.R. 586 R/W RESIDUAL - 0.910 ACRES IN S.R. 586 R/W



REFERENCE DOCUMENTS

 DDDT
 R/W
 PLAN
 SH
 575
 SEC
 D (MUS-586-0.00)
 SHEET
 4/5

 DEED
 BDDK
 2049
 PAGE
 634
 DEED
 BDDK
 1016
 PAGE
 131

 DEED
 BDDK
 2055
 PAGE
 902
 DEED
 BDDK
 1517
 PAGE
 721

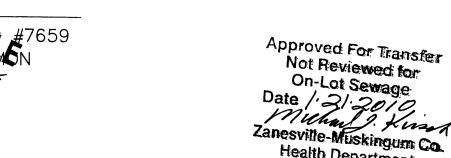
 DEED
 BDDK
 2183
 PAGE
 100
 DEED
 BDDK
 586
 PAGE
 850

 DEED
 BDDK
 2013
 PAGE
 933
 DEED
 BDDK
 1129
 PAGE
 124

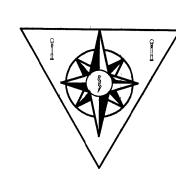
 DEED
 BDDK
 1136
 PAGE
 831
 DEED
 BDDK
 1983
 PAGE
 332

 DEED
 BDDK
 1969
 PAGE
 457
 DEED
 BDDK
 1146
 PAGE
 407

 MUSKINGUM
 CDUNTY
 TAX
 MAPS







H. Scott Harmon
Professional Land Surveyor
55 Margaret Lane ~ Granville, Ohio 43023
Tele: (740) 587-2989 ~ FAX (740) 587-2865