PARCEL 2E NORTHPOINTE DRIVE

IN THE NAME AND FOR THE USE OF THE MUSKINGUM COUNTY TRANSPORTATION IMPROVEMENT DISTRICT

Situated in the State of Ohio, County of Muskingum, Township of Muskingum, and being a part of Section 20, Township 2, Range 8 of the United States Military Lands and being more particularly described as follows:

Beginning at a stone found with an 'X' cut at the southwest corner of said Section 20, said point being THE TRUE POINT OF BEGINNING:

Thence N 01° 51' 35" E, a distance of 1358.22 feet along the grantor's westerly property line and the easterly line of a tract of land conveyed to Vista View Village, Inc. by Deed Book 643, Page 10, said line also being the westerly line of section 20 to a stone found at the grantor's northwesterly property corner;

Thence S 15° 16' 35" E, a distance of 435.83 feet across the grantor's property to an iron pin set;

Thence S 25° 49' 00" E, a distance of 252.95 feet continuing across the grantor's property to an iron pin set;

Thence S 37° 29' 15" E, a distance of 938.57 feet continuing across the grantor's property to an iron pin set;

Thence N 87° 35' 22" W, a distance of 841.01 feet along the grantor's southerly property line and the southerly line of section 20, said line also being the northerly line of a tract of line conveyed to John E. Bunting by Deed Book 757, Page 132 to **THE TRUE POINT OF BEGINNING** and containing 10.553 acres, more or less. Subject to all legal highways, easements and restrictions of record.

The above described area is contained within the Muskingum County Auditor's Parcel Number 44-40-02-19-000 of which 0.000 acres, more or less are in the present road occupied.

Grantor claims title by instrument(s) recorded in Deed Book 1147, Page 677 of the Muskingum County Recorder's Office.

This description is based on a survey for the Muskingum Transportation Improvement District from 1998-1999 by M-E Civil Engineering, Inc., under the direction of Tony W. Meacham, Registered Surveyor No. 7799.

The bearings in this description are based on a GPS control survey made in 1996 by the Muskingum County Engineer's Office and are for project use only.

Iron pins set are to be 3/4"x 30" topped by a 1 1/2" aluminum cap, stamped "M.C.T.I.D. R/W" and "M-E Companies PS 7531".

5-24-2000

reidue left 2wd.txt LEFT RESIDUE OF BRIAN G. JASPER & RAE ANN JASPER

Lot name: RESIDUE LEFT 2WD

East: 8371.0849 North: 1499.9480 Line Course: N 01-51-35 E Length: 1358.220 North: 2857.4526 East: 8415.1627 Line Course: S 15-16-35 E Length: 435.830 North: 2437.0221 East: 8529.9932 Line Course: S 25-49-00 E Length: 252.950 North: 2209.3185 East: 8640.1512 Line Course: S 37-29-15 E Length: 938.570

North: 1464.5763 East: 9211.3539

Line Course: N 87-35-22 W Length: 841.010 North: 1499.9489 East: 8371.0881

Line Course: S 73-31-30 W Length: 0.003 North: 1499.9481 East: 8371.0852

Perimeter: 3826.583 Area: 459,702 sq.ft. 10.553 acres

Mapcheck Closure - (Uses listed courses, radii, and deltas)

Error North: 0.00009 East: 0.00032

Precision 1: 11,593,718.566

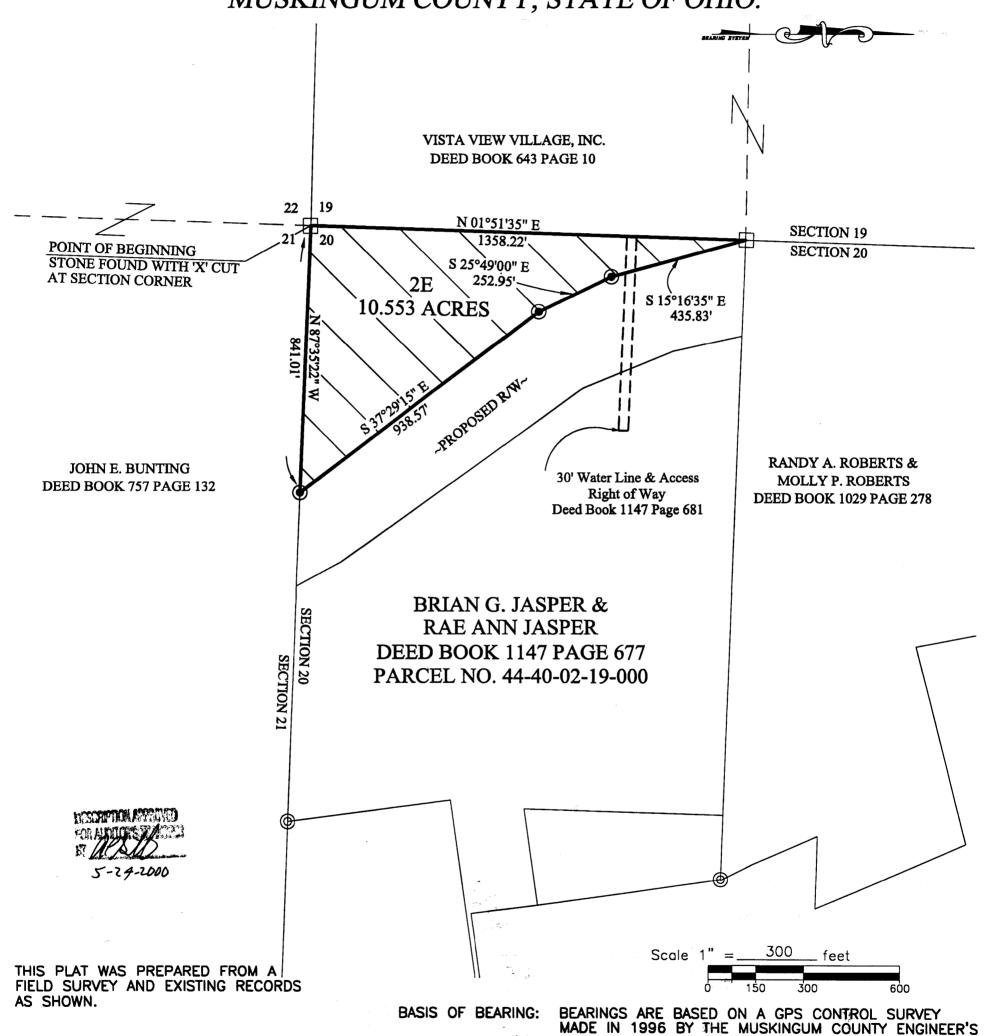


M-E CIVIL ENGINEERING INC.

635 BROOKSEDGE BOULEVARD WESTERVILLE, OHIO 43081 PHONE (614) 818-4900 FAX (614) 818-4902

Plat of Survey

BEING PART OF SECTION 20, TOWNSHIP 2, RANGE 8, U.S. MILITARY LANDS, MUSKINGUM TOWNSHIP, MUSKINGUM COUNTY, STATE OF OHIO.



BEARINGS ARE BASED ON A GPS CONTROL SURVEY MADE IN 1996 BY THE MUSKINGUM COUNTY ENGINEER'S OFFICE AND ARE FOR PROJECT USE ONLY.

THIS SURVEY WAS PERFORMED AT THE REQUEST OF: MUSKINGUM COUNTY TRANSPORTATION IMPROVEMENT DISTRICT FOR NORTHPOINTE DRIVE.

LEGEND

- R.R. spike set
- O-R.R. spike found
- - Iron pin/pipe found
- # Survey nail
- -Stone found
- State hwy r/w monument found
- cap stamped "M-E COMPANIES PS 7531"



CERTIFICATION

I hereby certify that this plat is a true and correct representation of an actual field survey performed under my responsible direction and supervision and is correct to the best of my knowledge.

Tony W. Meacham, P.S. No. 7799

Date of Survey

The above described area is contained within the Muskingum County Auditor's Parcel Number 44-40-02-19-000 of which 0.000 acres, more or less are in the present road occupied.

Grantor claims title by instrument(s) recorded in Deed Book 1147, Page 677 of the Muskingum County Recorder's Office.

This description is based on a survey for the Muskingum Transportation Improvement District from 1998-1999 by M-E Civil Engineering, Inc., under the direction of Tony W. Meacham, Registered Surveyor No. 7799.

The bearings in this description are based on a GPS control survey made in 1996 by the Muskingum County Engineer's Office and are for project use only.

Iron pins set are to be 3/4"x 30" topped by a 1 1/2" aluminum cap, stamped "M.C.T.I.D. R/W" and "M-E Companies PS 7531".

5-24-2000

2wl.txt

BRIAN G. JASPER & RAE ANN JASPER TRACT

Lot name: 2WL

North: 1168.4369 East: 3028.6905 Line Course: N 37-29-15 W Length: 938.570 North: 1913.1792 East: 2457.4877 Line Course: N 25-49-00 W Length: 252.950 North: 2140.8828 East: 2347.3298 Line Course: N 15-16-35 W Length: 435.830 North: 2561.3132 East: 2232.4992 Line Course: S 87-35-38 E Length: 302.090 North: 2548.6308 East: 2534.3229 Line Course: S 12-40-20 E Length: 221.080 East: 2582.8219 North: 2332.9361 Line Course: S 22-26-00 E Length: 304.570 North: 2051.4146 East: 2699.0483 Line Course: S 36-00-00 E Length: 934.380 North: 1295.4853 East: 3248.2631 Line Course: S 28-20-30 E Length: 158.450 North: 1156.0284 East: 3323.4838 Line Course: N 87-35-22 W Length: 295.060 North: 1168.4385 East: 3028.6849 Line Course: S 73-39-07 E Length: 0.006 North: 1168.4368 East: 3028.6907

Perimeter: 3842.986 Area: 439,597 sq.ft. 10.092 acres

Mapcheck Closure - (Uses listed courses, radii, and deltas)
Error Closure: 0.0002 Course: S 73-39-16 E
Error North: -0.00006 East: 0.00021

Precision 1: 17,222,978.774

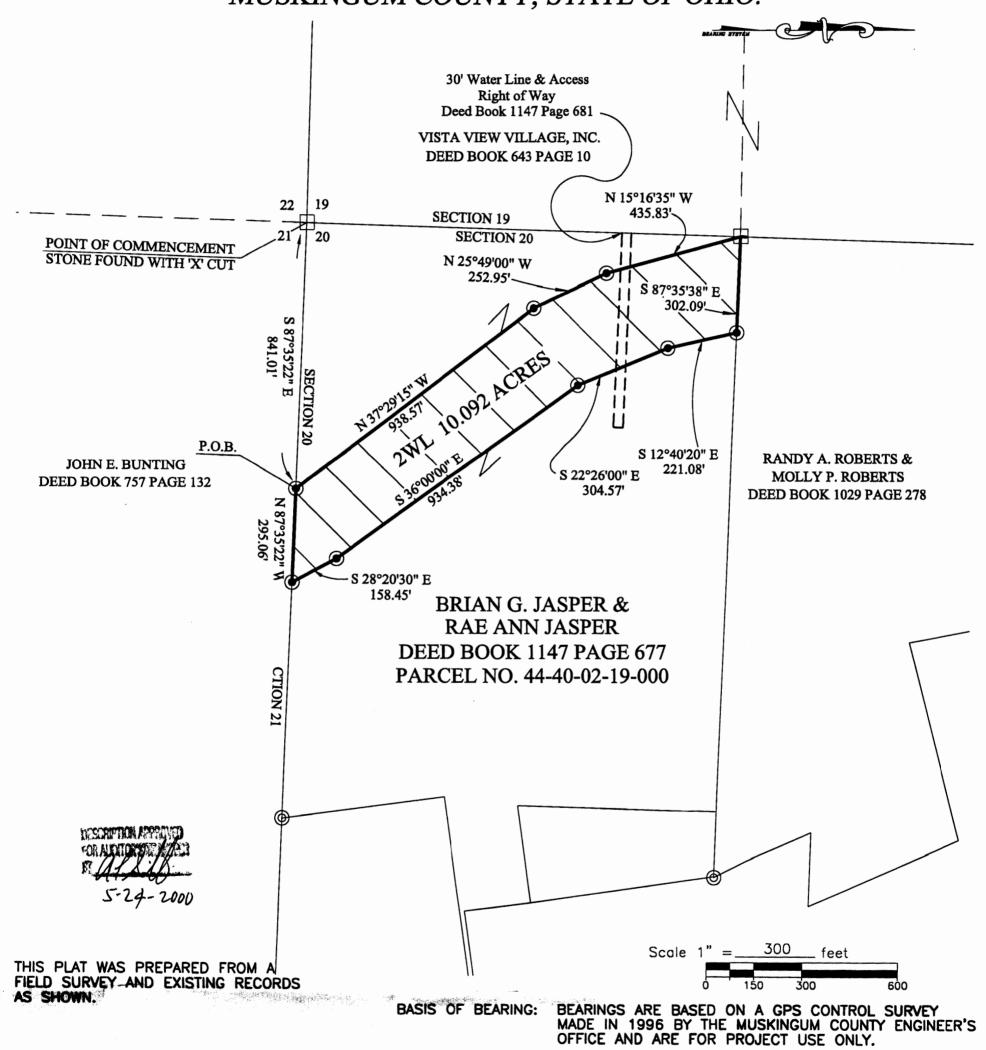


M-E CIVIL ENGINEERING INC.

635 BROOKSEDGE BOULEVARD WESTERVILLE, OHIO 43081 PHONE (614) 818-4900 FAX (614) 818-4902

Plat of Survey


BEING PART OF SECTION 20, TOWNSHIP 2, RANGE 8, U.S. MILITARY LANDS, MUSKINGUM TOWNSHIP, MUSKINGUM COUNTY, STATE OF OHIO.



THIS SURVEY WAS PERFORMED AT THE REQUEST OF: MUSKINGUM COUNTY TRANSPORTATION IMPROVEMENT DISTRICT FOR NORTHPOINTE DRIVE.

LEGEND

- R.R. spike set
- O-R.R. spike found
- - Iron pin/pipe found
- ⊕ Survey nail
- _ Stone found
- - State hwy r/w monument found
- - 3/4" dia. iron pin set with an aluminum cap stamped "M-E COMPANIES PS 7531"



CERTIFICATION

I hereby certify that this plat is a true and correct representation of an actual field survey performed under my responsible direction and supervision and is correct to the best of my knowledge.

Fony W. Meacham, P.S. No. 7799

11-1-99 Date of Survey

PARCEL 2PR NORTHPOINTE DRIVE

IN THE NAME AND FOR THE USE OF THE MUSKINGUM COUNTY TRANSPORTATION IMPROVEMENT DISTRICT

Situated in the State of Ohio, County of Muskingum, Township of Muskingum, and being a part of Section 20, Township 2, Range 8 of the United States Military Lands and being more particularly described as follows:

Commencing from a stone found at the southwesterly corner of a tract of land conveyed to Randy A. Roberts & Molly P. Roberts by Deed Book 1029, Page 278;

Thence S 15° 16' 35"E, a distance of 435.83 feet leaving said southwesterly corner and along the westerly proposed right of way line of Northpointe Drive to a point, said point being **THE TRUE POINT OF BEGINNING**:

Thence S 87° 27' 59" E, a distance of 310.39 feet leaving said right of way line to a point;

Thence S 22° 26′ 00″ E, a distance of 33.09 feet along the easterly proposed right of way line of Northpointe Drive to a point;

Thence N 87° 27' 59" W, a distance of 314.72 feet leaving said right of way line to a point;

Thence N 15° 16' 35" W, a distance of 31.51 feet along the westerly proposed right of way line of Northpointe Drive to **THE TRUE POINT OF BEGINNING** and containing 0.215 acres, more or less. Subject to all legal highways, easements and restrictions of record.

The above described area is contained within the Muskingum County Auditor's Parcel Number 44-40-02-19-000 of which 0.000 acres, more or less are in the present road occupied.

Grantor claims title by instrument(s) recorded in Deed Book 1147, Page 681 of the Muskingum County Recorder's Office.

This description is based on a survey for the Muskingum Transportation Improvement District from 1998-1999 by M-E Civil Engineering, Inc., under the direction of Tony W. Meacham, Registered Surveyor No. 7799.

The bearings in this description are based on a GPS control survey made in 1996 by the Muskingum County Engineer's Office and are for project use only.

FOR ALTHOUGH A 17:00.00 FOR ALTHOUGH A 17:00.00 5-24-2000 vista view village inc.

Parcel name: 2pr-c

North: 1268.9533 East: -676.9927

Line Course: S 87-27-59 E Length: 310.390

North: 1255.2324 East: -366.9062

Line Course: S 22-26-00 E Length: 33.090

North: 1224.6465 East: -354.2787

Line Course: N 87-27-59 W Length: 314.720

North: 1238.5589 East: -668.6911

Line Course: N 15-16-35 W Length: 31.510

North: 1268.9555 East: -676.9932

Line Course: S 12-14-24 E Length: 0.002

North: 1268.9535 East: -676.9928

Perimeter: 689.712 Area: 9,376 sq.ft. 0.215 acres

Mapcheck Closure - (Uses listed courses, radii, and deltas)

Error Closure: 0.0002 Course: N 12-14-21 W

Error North: 0.00020 East : -0.00004

Precision 1: 3,438,660.872

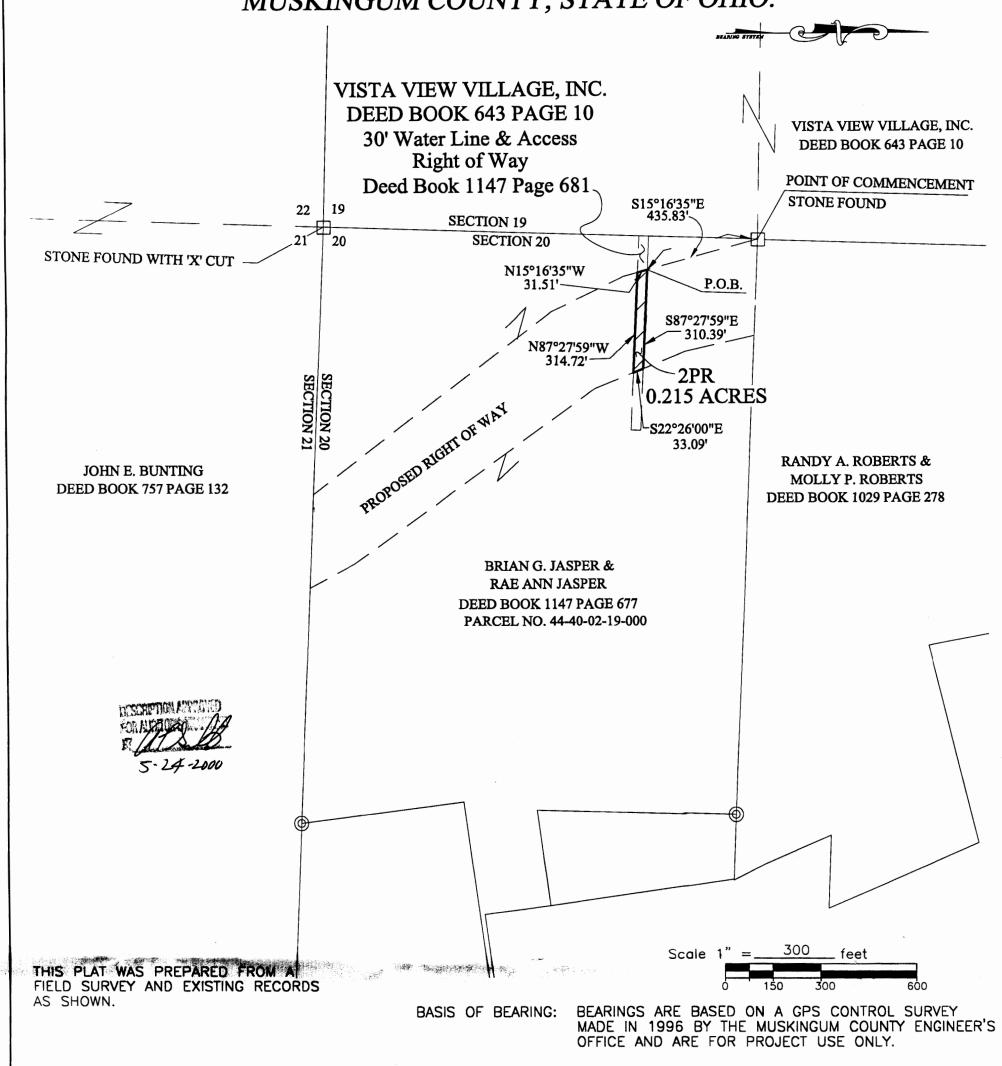


M-E CIVIL ENGINEERING INC.

635 BROOKSEDGE BOULEVARD WESTERVILLE, OHIO 43081 PHONE (614) 818-4900 FAX (614) 818-4902


Plat of Survey

BEING PART OF SECTION 20, TOWNSHIP 2, RANGE 8, U.S. MILITARY LANDS, MUSKINGUM TOWNSHIP, MUSKINGUM COUNTY, STATE OF OHIO.



LEGEND

- R.R. spike set
- O-R.R. spike found
- - Iron pin/pipe found
- ⊕ Survey nail
- _ Stone found
- State hwy r/w monument found
- 3/4" dia. iron pin set with an aluminum cap stamped "M-E COMPANIES PS 7531"



THIS SURVEY WAS PERFORMED AT THE REQUEST OF: MUSKINGUM COUNTY TRANSPORTATION IMPROVEMENT DISTRICT FOR NORTHPOINTE DRIVE.

CERTIFICATION

I hereby certify that this plat is a true and correct representation of an actual field survey performed under my responsible direction and supervision and is correct to the best of my knowledge.

Tony W. Meacham, R.S. No. 7799

3-24-00 Date of Survey