ろから

DESCRIPTION FOR RICHVALE ROAD EXTENDED RIGHT OF WAY

Situated in the State of Ohio, County of Muskingum, Township of Muskingum, bounded and described as follows:

Commencing at an iron pin found at the northwest corner of the southwest corner of Section 22, Township 2, Range 8, United States Military Lands; thence along the north line of said section quarter South 88 degrees 18 minutes 56 seconds East 1258.23 feet to a point in the new centerline of S.R. 60; thence continuing along the north line of said section quarter South 87 degrees 33 minutes 21 seconds East 1410.57 feet to a point in the centerline of Richvale Rd., also being the northeast corner of said quarter section; thence along the east section line South 01 degrees 28 minutes 32 seconds West 25.00 feet to an iron pin, the principle place of beginning;

thence continuing along the east section line South 01 degrees 28 minutes 32 seconds West 5.00 feet to a point on the new south right of way line of Richvale Road; thence North 88 degrees 04 minutes 16 seconds West 1111.90 feet to a point; thence North 87 degrees 33 minutes 21 seconds West 180.09 feet to a point on the east right of way of S.R. 60;

thence along the right of way of S.R. 60 North 10 degrees 35 minutes 46 seconds East 15.15 feet to a point on the existing right of way of Richvale Road;

thence along the existing right of way of Richvale Road South 87 degrees 33 minutes 21 seconds East 1289.71 feet to the place of beginning, containing 0.32 acres, more or less, subject to all legal road right of ways and applicable easements, written or implied.

This description is written on December 8, 1999 by Douglas R. Davis (Reg. Surv. No. and is based on record documents.

Date

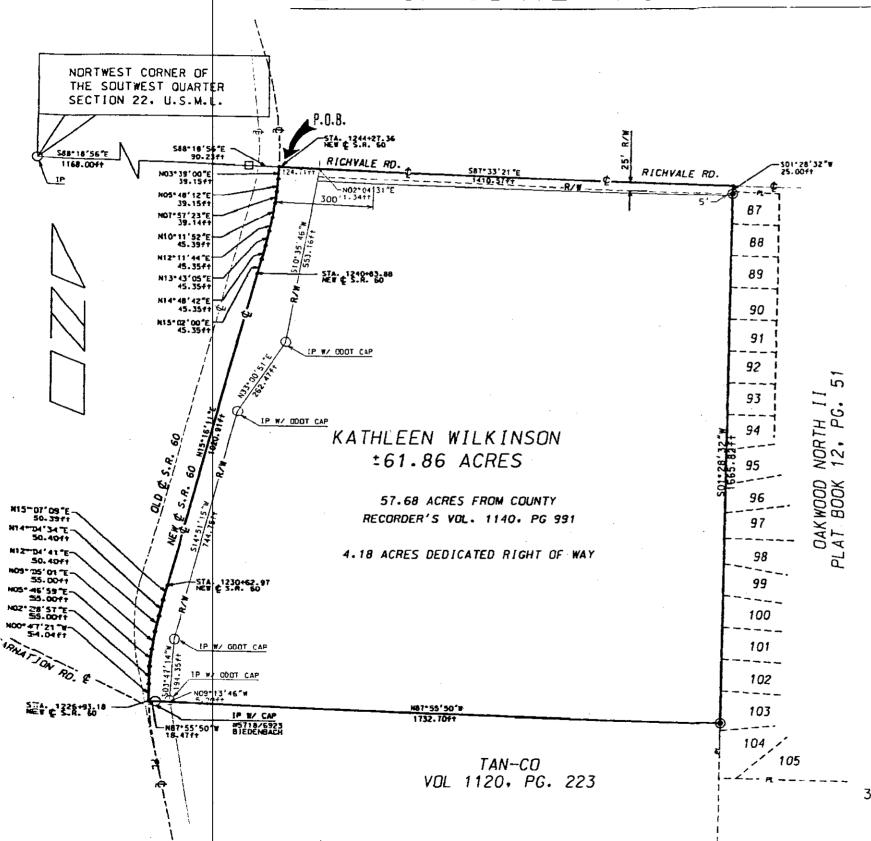
12/13/99 ATE OF

Douglas R. Davis Reg. Surv. No. 7972

> OFFICE COPY NOT RECORDABLE

PROTESSIONAL SUR

PLAT OF SURVEY FOR KATHLEEN WILKINSON



STATE OF OHIO

MUSKINGUM COUNTY, MUSKINGUM TOWNSHIP

SOUTHWEST QUARTER OF SECTION 22

TOWNSHIP 2, RANGE 8,

UNITED STATES MILITARY LANDS

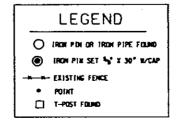
BASIS OF BEARING:
BEARINGS SHOWN HEREON ARE TO AN ASSUMED MERIDIAN
AND ARE USED TO DENOTE ANGLES ONLY.
BEARINGS ARE BASED ON THE NEW CENTERLINE OF S.R. 60,
MORE SPECIFICALLY THE BEARING BETWEEN CENTERLINE STA.
1230+62.97 AND CENERLINE STA. 1240+83.88
AS BEING NORTH 15 DEGREES 16 MINUTES 11 SECONDS EAST.

PERTINENT DOCUMENTS AND SURVEYS USED: 1. DEED REFERENCES SHOWN 2. TAX MAPS

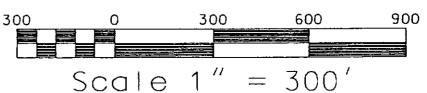
3. SURVEY RECORDS FOUND IN THE MUSKINGUM COUNTY ENGINEERS OFFICE. ZANESVILLE. OHIO

PART OF PARCEL NO. : 44-44-48-01-18

OFFICE COPY NOT RECORDABLE



DESCRIPTION ATTROVED FOR AUDITOR'S 22 ACTER BY 12-21-99



DADECO

320 SKYLINE DRIVE ZANESVILLE, DHID 43701 (740) 452-7262

I HERE BY CERTIFY THIS
PLAT TO BE CORREC
AS SURVEYED BY DADECT
ENGINEERING JULY 1, 1999

DOUGLAD R. DAVIS

K'ATHLEEN WILKINSON PLAT OF SURVEY

DATE 07/01/99