Situated in the State of Ohio, County of Muskingum, Township of Newton, Township 15, Range 14, Section 18, Bounded and described as follows:


Beiug Part of Rollin Jenkins Vol. 1083, Page 146 Parcel Number 47-38-18-08-000


Commencing at the Northeast Corner of Southeat Quarter of Section 13; Thence South 00 16'08"West 3025.20 feet to a point in Rucker Road, The Place of Beginning; Thence leaving Rucker Road and along split line of Rollin Jenkins Vol. 1083, Page 146 South 81 41'24" East 1300.78 feet to an iron pin set, passing an iron pin set at 41.50 feet; Thence South 00 16'36" West along Herman Crock Vol. 1613, Page 207, 405.70 feet to an iron bolt found; Thence along E. Bowman North 81 43'16" West 951.92 feet to an iron pin found; Thence alongJ.S. Properties Vol.1134, Page 287 the following two Courses and Distances North 00 16'15" East 252.29 feet toan iron pin found, and North 81 4; '22" West 348.74 feet to point on section line, passing an iron pin found at 322.07 feet; Thence along section line in Rucker Road north 00 16'08" East 153.94 feet to the Place of Beginning. Containing 10.01 acres more or less.

Bearings are based on the East line of Section 13. Bearing South 00 16'08" West.

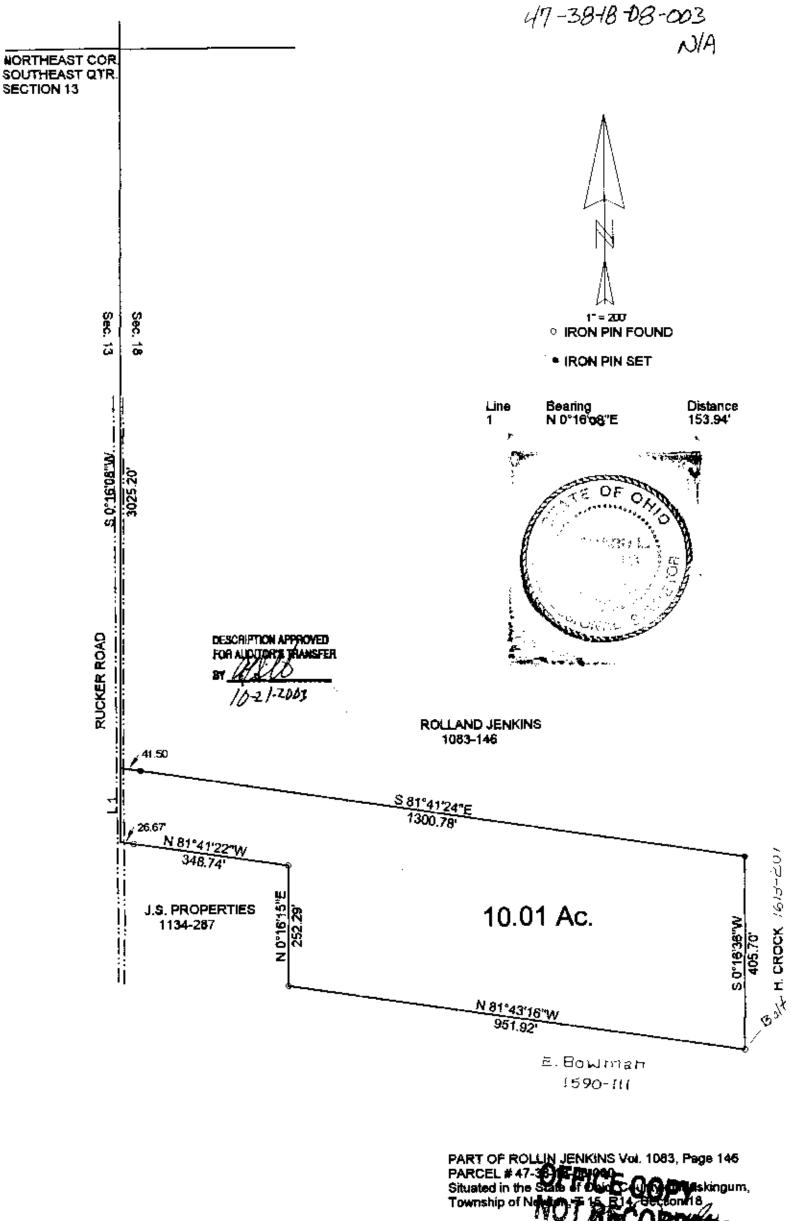
Above description is based on a survey by R.L. Daniels, Registered Surveyor No. 5410 Oct. 16, 2003, and is intended for legal transfer of property described and does not intend to describe all or any easments of record nor encroachments unless otherwise indicated.

Iron pins set are No.5 reinforced bars 30 inches long with plastic ID. caps.





Page 1



ORDABLE Ċ

10/16/03