Edna Wilkens 10/10/86

Situated in the State of Ohio, County of Muskingum, Township of Newton, T 15, R 14, Southwest Quarter of Section 19, bounded and described as follows:

Commencing at the Northeast corner of the Southwest Quarter of Section 19; thence on section line North 540 40' West 1976.78 feet; thence leaving section line South 5° 20' West 127.83 feet to an axel on the Southwest corner of Donald Fisher property; thence South 240 34' 52" East 453.70 feet to an axel ou the North 23° 35' 10" West 155.03 feet to an iron pin found on the Northwest corner of Arthur Hayes property, the place of beginning; thence North 23° 35' 10" West 100.00 feet to an iron pin found at the Southwest corner of Let No. One (1) of Krefft's Addition to East Fultonham recordrd in Plat Book 4, Page 27; thence North 75° 14' 50" West 132.00 feet to West side of Hoever Avenue Extended passing an iron pin at 131.50 feet; thence along said road South 23° 36' 23" West 99.81 feet to an iron pin found; thence leaving said road South 75° 09' 50" West 132.00 feet to the place of beginning, centaining 0.30 acres more or less.

East

47-56-62=00

PIA

Bearings are based on the North line of the Southwest Quarter of Section 19 bearing North 840 40' West.

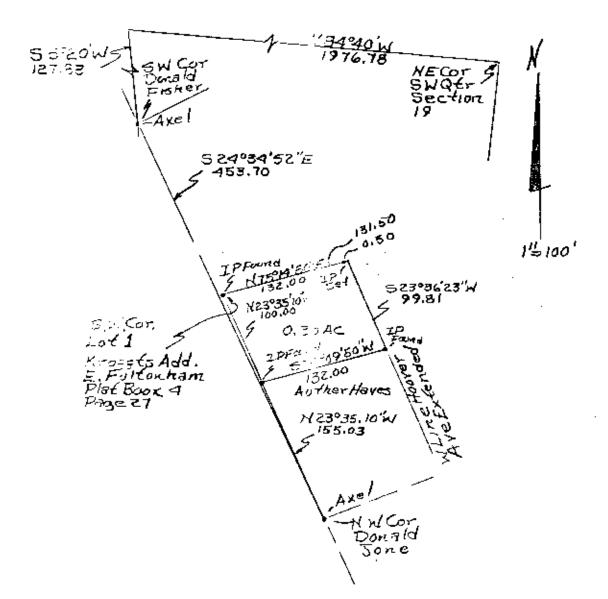
Being all of Auditor's Parcel No. 47-47-56-02-20-000.

Survey & Description By: OFFICE COPY


R. L. Dan TE ECORDABLE

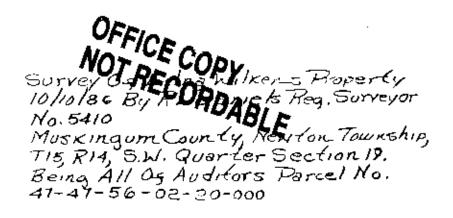
Registered Surveyor No. 5410

DESCRIPTION APPROVED for Auditor's transfer 9 Manlel 10-20-86



\_





47-56-02-00 19-15-14

Columbia Portland Coment 5/13/85

Tract Seven

Situated in the State of Ohio, County of Muskingum, Township of T 15, R 14, Southeast and Southwest Quarters of Section 19, bounded and described as follows:

Commencing at the Northeast corner of the Southwest Quarter of Section 19; thence South 5° 50' 52" West 935.75 feet; thence South 62° 14' 35" East 230.58 feet to the place of beginning; thence South 21° 58' 46" West 176.87 feet; thence North 79° 12' 25" West 544.37 feet to an iron pin on O. R. T. A. Railroad right-of-way; thence on a 831.47 foot radius curve to the right 630.30 feet the cord of which bears North 57° 29' 25" West 615.32 feet to an iron pin; thence North 25° 23' West 140.49 feet to the center of Jonathan Creek passing an iron pin at 52.49 feet; thence along Jonathan Creek the following two courses and distances, South 80° 18' 34" East 643.44 feet and South 62° 14' 35" East 616.76 feet to the place of beginning, containing 7.01 acres more or less. 5.44 acres in the Southwest Quarter of Section 19 and 1.57 acres in the Southeast Quarter of Section 19.

Bearings are based on the East line of the Southwest Quarter of Section 19 bearing South 5° 50' West.

Being Auditors Parcel No. 47-04897.

& Description By: ECOPY R. L. Danie CORDANLE 5410 Registered Survey ABLE 5410

## 47-47-56-02-00-802