Ralph Desarro, Jr.

Situated in the State of Ohio, County of Muskingum, Township of Newton, Village of Beam City, First Addition Plat Book 4, page 35, Township 15, Range 14, Section 34, bounded and described as follows:

Being all of Ralph Desarro..., Jr. and Sue Desarrow Deed Volume 791, page 149 and Volume 951, page 328, Parcel No.(s) 47-92-04-05-000 and 47-92-04-06-000.

said street 20.00 feet to the place of beginning containing 0.061 Acres more or less.

Parcel One

Being the East half of a 40.00 foot wide street between Lots 132 and 133 of said addition; Commencing at an iron pin found at the Northeast corner of Lot 135 of said addition; Thence North 85°50'00" West along Fourth Street (50 feet wide0 120.00 feet to a point, Place of Beginning 5 Thence South 04°10'00" West along Lot 133 132.00 feet to a point; Thence North 85°50'00" West 20.00 feet to an iron pin reset at the center of a vacated 40.00 foot wide street; Thence North 04°10'00" East along the center of vacated street 132.00 feet to an iron pin found on the South line of Fourth Street; Thence South 85°50'00" East along

Part Of Parcel 06

Parcel Two

Being Lot 132 and the West half of adjoining vacated 40-foot street; Commencing at an iron pin found at the Northeast corner of Lot 135 of the First Addition to Beam City Plat Book 4, page 35; Thence North 85°50'00" West 140.00 feet to an iron pin found at the center of vacated street, the place of beginning; Thence South 04°10'00" West along the center of vacated street (Beam Road) 132.00 feet to an iron pin reset; Thence North 85°50'00" West 60.00 feet to an iron pin set passing the southeast corner of Lot 132 at 20.00 feet; Thence North 04°10'00" East along Lot 131 132.00 feet to an iron pin set on the South line of Fourth Street (50 feet wide); Thence South 85°50'00" East along Fourth Street 60.00 feet to the place of beginning passing the Northeast corner of Lot 132 at 40.00 feet containing 0.182 Acres more or less.

Bearings are based on the First Addition to Bearn City Plat Book 4, page 35.

Above description is based on a survey by R.L. Daniels, Registered Surveyor No. 5410, April 2, 2007, and is intended for the legal transfer of property described and does not intend to describe all or any easements of record nor encroachments unless otherwise indicated.

Iron pins set are No. 5 reinforced bars 30 inches long with plastic ID caps.

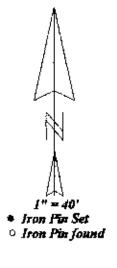
Reference: Deed Volume 791, page 149 and Volume 951, page 328.

OFFICE COPY

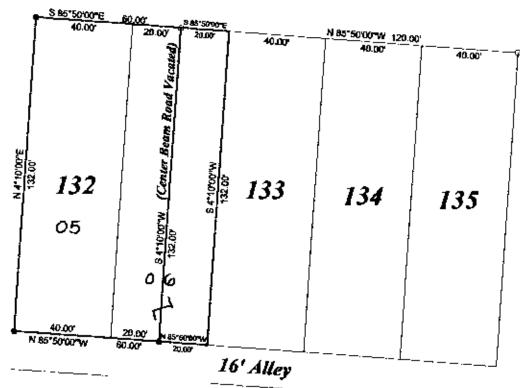
NOT RECOPUABLE MUSKINGUM COUNTY

PLANNING COMMISSION DIRECTOR

10/14/07 \$100.00
Date Fee Paid



FOURTH STREET



MAIN STREET

Approved For Transfer On-Lot Sewage O.K.


Zanesville - Musidingum Co. Health Department

<u>APPROVED</u> MINOR LOT SPLIT ONLY MUSKINGUM COUNTY PLANNING COMMISSION DIRECTOR

Date

Fee Paid

100.00



Ralph Dessaro Jr. Volume 791, page 149 and Volume 951, page 328
Parcel No. 47-92-04-05-000 and 47-92-04-06-000

State of Ohio, Muskingum County, Newton Township, Village of Beam City, Plat of First Addition to Beam City 15. Range 14, Section 34.