Survey for R. B. Rollins

Being in the City of Zanesville, County of Muskingum, State of Ohio, and bounded and described as follows:

Commercing at an iron pin found at the northeast corner of Lot 30 of Fair Oaks Addition to the City of Zanesville (Plat Book 2, Page 35), thence along the west line of Moxahala Avenue North 00 degrees 35 minutes 00 seconds West 100,00 feet to an iron pin set on the northeast corner of Lot 18 of Fair Oaks Addition to the City of Zanesville, the principle place of beginning for this parcel;

thence leaving the west line of Moxahala Ave. and along the north line of Lot 18, also being the south line of Lot 11. South 89 degrees 25 minutes 00 seconds West 135,00 feet to an iron pin set on the northwest corner of Lot 18 and the south west corner of Lot 11;

thence leaving the north line of Lot 18 and along the east line of a 16-5' alloy North 13 degrees 15 minutes 49 seconds West 51.25 feet to a pk-nail set on the northwest corner of Lot 11,

thence along the north line of Lot 11 North 89 degrees 25 minutes 00 seconds East 146-25 feet to an iron pin set on the northeast corner of Lot 11;

thence along the west line of Moxahala Ave. South 09 degrees 35 minutes 00 seconds East 50 00 feet to the principle place of beginning, containing 0.16 acres, more or less.

Iron pins set are 5/8 inch rebar, 30 inches long with yellow 1D cap stamped DAYIS #7972;

Subject to all legal right-of-ways, easements, restrictions, zoning regulations either written or implied and any pertinent facts disclosed from a full and accurate title search including easements and right-of-ways.

The bearings for this survey are for angle calculations only and are based on an assumed meridian. This legal description prepared on May 8, 2000 by Douglas R. Davis, registered Surveyor No. 7972, and based on a field survey performed by DADECO Engineering.

All of Parcel No.: 81-07-02-22-000

References:

DR 484-136

٠,


DR 743-206

Plat Book 2, Page 35

Douglas R. Davis, P.S. ABLE

5-24-2000

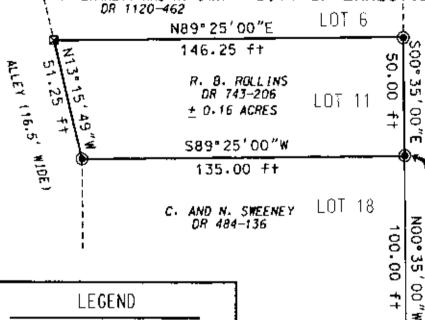
Shaper Date:



PLAT OF SURVEY FOR R. B. ROLLINS

STATE OF OHIO MUSK INGUM COUNTY FAIR OAKS ADDITION TO THE


CITY OF ZANESVILLE I. BARNETT AND R. GRAY



LEGEND

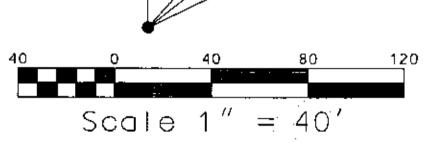
- IRON PIN SET "x"x30" W/ CAP MARKED (DAVIS 7972)
- IRON PIN FOUND
- P.K. NAIL SET

I HERE BY CERTIFY THIS PLAT TO BE CORRECT AS SURVEYED BY DADECO ENGINEERING MAY 19, 2000



OUGLAS R. DAVIS

PSL# \$7972 DATE: MAY 19, 2000



MOXAHALA AVENUE (66'

P.O.B.

ALL OF PARCEL NO. : 81-07-02-22-000

PERTINENT DOCUMENTS AND SURVEYS USED:

- 1. DEED REFERENCES SHOWN
- 2. TAX MAPS
- SURVEY RECORDS FOUND IN THE MUSKINGUM COUNTY ENGINEERS OFFICE, ZAMESVILLE, DHID

5-24-2000

NORTHEAST CORNER OF LOT 30 OF FAIR DAKS ADDITION TO THE CITY

OF ZANESVILLE (PLAT BOOK 2. PAGE 35 1

BASIS OF BEARING: BEARINGS SHOWN HEREON ARE TO AN ASSUMED MERIDIAN AND ARE USED TO DENOTE ANGLES ONLY.

TIS RICHEY ROAD ZANESVILLE. DHID 43701 (740) 452-7262

R. B. ROLLINS PLAT OF SURVEY

05/19/00