82-15-05-29 717 EPPLEAUE

Homer O. Pyle & Gladys L. Pyle to Don Thompson

Situated in the State of Ohio, County of Muskingum, City of Zanesville, part of Patty Tupper's Subdivision, Recorded in Deed Book "O", Page 515, bounded and described as follows:

Being all of Homer & Gladys Pyle property, Recorded in Vol. 521, Page 930, Parcel Number 80-82-15-05-29-000.


Commencing at the Southwest corner of Lot 3 of Patty Tupper's Subdivision; thence North 90°00' 00" East 78.70 feet to an iron pin found, the place of beginning (P.O.B. is 105.25 feet North 90°00' 00" East of the intersection of the North line of Eppley Ave. and the East line of Pine Street); thence North 00°01' 56" East along the East line of the City of Zanesville (Fire Station), Vol. 443, Page 648, 143.85 feet to the South line of a 16.00 foot wide alley; thence along said alley North 90°00' 00" East 72.00 feet to an iron pin set; thence South 00°01' 56" West along C. Davis, Vol. 1025, Page 62, 143.85 feet to an iron pin set; thence along the North line of Eppley Ave. South 90°00' 00" West 72.00 feet to the place of beginning, containing 0.238 acres more or less.

Bearings are based on Eppley Ave. bearing North 90° 00' 00" East.

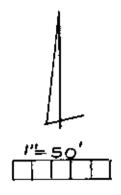
Above description is based on the survey by R. L. Daniels, Registered Surveyor No. 5410, June 5, 1997 and is intended for legal transfer of property described and does not intend to describe all or any easements of record nor encroachments unless otherwise indicated.

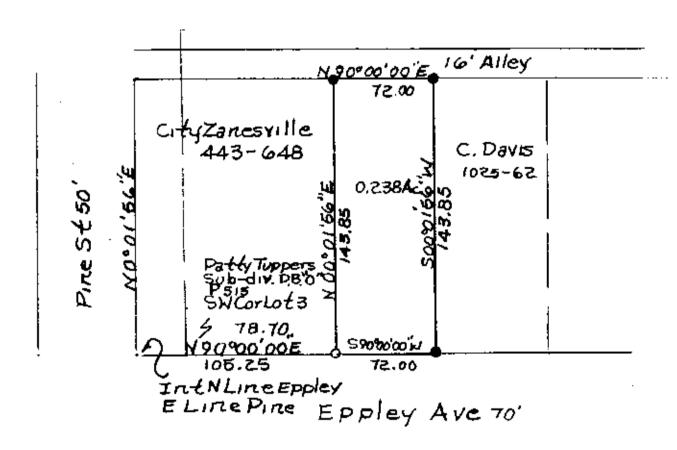
Iron pins set are No. 5 reinforcing bars 30 inches long with plastic I. D. caps.

Regerence: Volume 521, Page 930.



DESCRIPTION APPROVED
FOR AUDITORS TRANSFER
BY 17 A 19 7





OIron Pins Found

• Iron Pins Set No. 5 Reinf

Bar 30"Lg Plastic I.D.Cap



Homer+Gladys Pyle Y-50c-P930 Parcell 16 Bp-82-15-05-29-000 Station Wile Copy Muskingum, City Of a Copy Muskingum, City Of a Copy Mile 6-6-97 RL. Daniels Habyur, 5410